

ROCKWALL CITY COUNCIL MEETING

Monday, August 5, 2024 - 5:00 PM

City Hall Council Chambers - 385 S. Goliad St., Rockwall, TX 75087

I. Call Public Meeting to Order

II. Executive Session

The City of Rockwall City Council will recess into executive session to discuss the following matter as authorized by chapter 551 of the Texas government code:

- 1. Discussion regarding status of City of Rockwall vs. Richard Brooks & Lake Pointe Health Science Center, pursuant to §551.071 (Consultation with Attorney)
- 2. Discussion regarding Economic Development prospects, projects, and/or incentives, pursuant to §Section 551.087 (Economic Development)
- 3. Discussion regarding possible sale/purchase/lease of real property in the vicinity of the downtown area, pursuant to Section §551.072 (Real Property) and Section §551.071 (Consultation with Attorney)
- **4.** Discussion regarding (re)appointments to city regulatory boards and commissions, pursuant to §551.074 (Personnel Matters)
- III. Adjourn Executive Session
- IV. Reconvene Public Meeting (6:00 P.M.)
- V. Invocation and Pledge of Allegiance Mayor Pro Tem Jorif
- VI. Appointment Items
 - **1.** Appointment with Planning & Zoning Commission representative to discuss and answer any questions regarding planning-related cases on the agenda.

VII. Open Forum

This is a time for anyone to address the Council and public on any topic not already listed on the agenda or set for a public hearing. To speak during this time, please turn in a (yellow) "Request to Address City Council" form to the City Secretary either before the meeting or as you approach the podium. Per Council policy, public comments should be limited to three (3) minutes out of respect for others' time. On topics raised during Open Forum, please know Council is not permitted to respond to your comments during the meeting since the topic has not been specifically listed on the agenda (the Texas Open Meetings Act requires that topics of discussion/deliberation be posted on an agenda not less than 72 hours in advance of the Council meeting). This, in part, is so that other citizens who may have the same concern may also be involved in the discussion.

VIII. Take Any Action as a Result of Executive Session

IX. Consent Agenda

These agenda items are routine/administrative in nature, have previously been discussed at a prior City Council meeting, and/or they do not warrant Council deliberation. If you would like to discuss one of these items, please do so during "Open Forum."

- 1. Consider approval of the minutes from the July 15, 2024 city council meeting, and take any action necessary.
- 2. P2024-026 Consider a request by Brian Berry of PR BBS, LLC for the approval of a <u>Final Plat</u> for Lot 1, Block A, Vigor Way Plaza Addition being a 1.74-acre parcel of land identified as Lot 1, Block A, BW Plus Executive Residency Addition, City of Rockwall, Rockwall County, Texas, zoned Commercial (C) District, situated within the IH-30 Overlay (IH-30 OV) District, addressed as 550 E. IH-30, and take any action necessary.
- 3. Z2024-028 Consider a request by David Naylor of Rayburn Electric Cooperative for the approval of an ordinance for a Zoning Change from Planned Development District 44 (PD-44), Commercial (C) District, and Heavy Commercial (HC) District to Planned Development District 44 (PD-44) for Commercial (C) District and Heavy Commercial (HC) District land uses for a 95.00-acre tract of land identified as Tract 3 of the W. H. Barnes Survey, Abstract No. 26; Lots 6, 7, 8, & 9, Block A, Rayburn Country Addition; Lot 1, Block 1, Helwig Addition; and Lot 1, Block A, Estep Addition, City of Rockwall, Rockwall County, Texas, zoned Commercial (C) District, Heavy Commercial (HC) District, and Planned Development District 44 (PD-44) for Commercial (C) District land uses, situated within the SH-205 Overlay (SH-205 OV) District, generally located in between Mims Road, Sids Road, and S. Goliad Street [SH-205], and take any action necessary (2nd Reading).
- 4. **Z2024-030** Consider a request by David Bohorquez for the approval of an **ordinance** for a Specific Use Permit (SUP) for Residential Infill Adjacent to an Established Subdivision on a 0.2273-acre parcel of land identified as Lot 5, Block B, Harbor Landing, Phase 2, City of Rockwall, Rockwall County, Texas, zoned Planned Development District 8 (PD-8) for Single-Family 10 (SF-10) District land uses, addressed as 329 Harborview Drive, and take any action necessary **(2nd Reading)**.

X. Action Items

If your comments are regarding an agenda item below, you are asked to speak during Open Forum.

- 22024-029 Discuss and consider a request by Ben Lewis for the approval of an ordinance for a Specific Use Permit (SUP) for a Detached Garage that exceeds the maximum size and height on a 0.3168-acre parcel of land identified as Lot 3, Block 5, Garner Addition, City of Rockwall, Rockwall County, Texas, zoned Single-Family 10 (SF-10) District, situated within the North SH-205 Overlay (N. SH-205 OV) District, addressed as 911 N. Alamo Street, and take any action necessary (2nd Reading).
- 2. MIS2024-016 Discuss and consider a request for an appeal of a decision by the Planning and Zoning Commission concerning a request by John Hagaman of Sabre Realty for the approval of a <u>Miscellaneous Case</u> for an <u>Exception</u> to allow artificial or synthetic plant materials on a 10.104-acre parcel of land identified as Lot 3 of the Carlisle Plaza Addition, City of Rockwall, Rockwall County, Texas, zoned Commercial (C) District, situated within IH-30 Overlay (IH-30 OV) District and the Scenic Overlay (SOV) District, addressed as 559 E. IH-30, and take any action necessary.

- 3. Discuss and consider a status update from the Rockwall Area Chamber of Commerce regarding Hotel Occupancy Tax ("HOT") funding received from the City and regarding programs offered through the Convention & Visitors Bureau on behalf of the City of Rockwall.
- **4.** Discuss and consider possible amendments to the City Charter and associated process, and take any action necessary.
- XI. City Manager's Report, Departmental Reports and Related Discussions Pertaining To Current City Activities, Upcoming Meetings, Future Legislative Activities, and Other Related Matters.
 - 1. Building Inspections Department Monthly Report
 - 2. Fire Department Monthly Report
 - **3.** Parks & Recreation Department Monthly Report
 - 4. Police Department Monthly Report
 - **5.** Sales Tax Historical Comparison
 - **6.** Water Consumption Historical Statistics

XII.	Adiournmen	+
AII.	Aulourninen	ı

This facility is wheelchair accessible and accessible parking spaces are available. Request for accommodations or interpretive services must be made 48 hours prior to this meeting. Please contact the City Secretary's Office at (972) 771-7700 or FAX (972) 771-7727 for further information.

The City of Rockwall City Council reserves the right to adjourn into executive session at any time to discuss any of the matters listed on the agenda above, as authorized by Texas Government Code ¶ 551.071 (Consultation with Attorney) ¶ 551.072 (Deliberations about Real Property) ¶ 551.074 (Personnel Matters) and ¶ 551.087 (Economic Development)

I, Kristy Teague, City Secretary for the City of Rockwall, Texas, do hereby certify that this Agenda was posted at City Hall, in a place readily accessible to the general public at all times, on the 2nd day of August 2024, at 5PM and remained so posted for at least 72 continuous hours preceding the scheduled time of said meeting.

Kristy Teague, City Secretary	Date Removed	
or Margaret Delaney, Asst. to the City Sect.		



ROCKWALL CITY COUNCIL MEETING

Monday, July 15, 2024 - 5:00 PM

City Hall Council Chambers - 385 S. Goliad St., Rockwall, TX 75087

I. Call Public Meeting to Order

Mayor Johannesen called the public meeting to order at 5:00 p.m. Present were Mayor Trace Johannesen, Mayor Pro Tem Clarence Jorif, and Councilmembers Mark Moeller, Anna Campbell, Dennis Lewis, and Tim McCallum. Also present was City Manager Mary Smith. Councilmember Sedric Thomas and Assistant City Manager, Joey Boyd were absent from the meeting. City Attorney Frank Garza was not present in person but listened in on the meeting remotely.

Mayor Johannesen read the below-listed discussion item into the record before recessing the public meeting to go into Executive Session.

II. Executive Session

1. Discussion regarding (re)appointments to city regulatory boards and commissions, pursuant to §551.074 (Personnel Matters)

III. Adjourn Executive Session

Council adjourned from Executive Session at 5:40 p.m.

IV. Reconvene Public Meeting (6:00 P.M.)

Mayor Johannesen reconvened the meeting at 6:00 p.m.

V. Invocation and Pledge of Allegiance - Councilmember Moeller

Councilmember Moeller delivered the invocation and led the Pledge of Allegiance.

VI. Appointment Items

1. Appointment with Planning & Zoning Commission representative to discuss and answer any questions regarding planning-related cases on the agenda.

No one was present for this item, so it was not addressed.

VII. Open Forum

Mayor Johannesen explained how Open Forum is conducted, asking if anyone would like to speak at this time.

Dr. Joan Terry 1530 Meadows Circle

Rockwall, TX 75087

Dr. Terry came forth and called out the names of numerous city staff members who participated in helping honor the late Claudette Hatfield. She indicated that these staff members all came together to collaborate and pull together a very wonderful celebration in honor of Claudette for all the work she has done over the years for the very successful Farmers Market event. She shared that in addition to the celebration in person, it was also decided that a beautiful park bench, including a stone wall that is very much a 'work of art' that surrounds the park bench, would be installed. Dr. Terry shared that the bench and its surroundings are absolutely phenomenal. She expressed huge gratitude to the following staff members, who she particularly wanted to be specifically named within the official minutes:

- From City Administration Mary Smith (City Manager); Joey Boyd (Asst. City Manager); David Sweet (Director of Admin. Services); Bethany Browning (Main St. Manager); and Laura Perez (Executive Assistant);
- From the Parks Department Travis Sales (Director of Parks & Recreation); Antero Ramos; Carlos Romero; Cory Mueller; Brandon Rose; Sergio Escobar; Daniel Norrell, Trenton Scruggs; Brian Sartain; and Kyle Pullen;
- From the Recreation Department Kraigen Eisaman; Cash Quinton; and Baylee Raymond.

She expressed that there are individuals in life that come along who you wish you had thanked in the moment but inadvertently failed to do so. She went on to explain a personal story about a problem she was dealing with at the rear of her home. She shared that she did not know what to do or who to call in the moment, so she called the city. She explained how the three staff members named below deserve huge accolades for then showing up at her home that day and helping her by moving a very large item from the rear of her home to the front of her home. She was so incredibly grateful for these staff members, and she wants to ensure they are properly thanked for their kind assistance that day.

From the Utilities Department – Aaron Morris; Randy Slayden and Jesse Rios.

She shared how grateful she has been for these city staff members and thanked Council for taking time to listen to her this evening.

Bob Wacker 309 Featherstone Rockwall, TX 75087

Mr. Wacker came forth to briefly share that he recently attended a debate rally, and the topic of 'affordable housing' came up. He shared that his daughter is a teacher and would like to have some 'affordable housing' so she could live here in Rockwall; however, that is not currently possible. He shared that he is going to support election candidates who ensure that future development retains its value and that whatever gets built makes things better than they were before being built. He went on to provide various comments about lot sizes as related to developments. He reminded that the 'community' is mainly its residents (not its businesses). He wants to make sure that the city council does not degrade our environment and that proper infrastructure is in place when Council reviews and approves developments. Also, he encouraged Council to ensure that whatever is proposed meets the city's Comp Plan and UDC.

There being no one else wishing to come forth and speak, Mayor Johannesen then closed Open Forum.

VIII. Take Any Action as a Result of Executive Session

Mayor Pro Tem Jorif moved to appoint John Hagaman to fill the vacant Planning & Zoning Commission seat with a (partial) term to expire in August of 2025. Councilmember McCallum seconded the motion, which passed unanimously (6 ayes with Thomas being absent).

IX. Consent Agenda

- 1. Consider approval of the minutes from the July 1, 2024, city council meeting, and take any action necessary.
- 2. Z2024-024 Consider a request by Samuel F. Sofronie for the approval of an ordinance for a <u>Specific Use Permit (SUP)</u> for Residential Infill in an Established Subdivision on a 0.3620-acre parcel of land identified as Lot 9 of the Greenlee Addition, City of Rockwall, Rockwall County, Texas, zoned Single-Family 10 (SF-10) District, addressed as 9 Amity Lane, and take any action necessary (2nd Reading).
- **3. Z2024-025** Consider a request by Teshia Brown on behalf of Justin Ripp for the approval of an ordinance for a *Specific Use Permit (SUP)* for *Solar Energy Collector Panels* on the roof of an existing *Commercial Indoor Amusement* facility (*i.e. Shenanigans*) situated on a five (5) acre parcel of land identified as Lot 2, Block A, Park Place Business Centre Addition, City of Rockwall, Rockwall County, Texas, zoned Commercial (C) District, situated within the IH-30 Overlay (IH-30 OV) District, addressed as 1290 E. IH-30, and take any action necessary **(2nd Reading)**.
- 4. Z2024-026 Consider a request by Ryszond Waszczvk for the approval of an ordinance for a <u>Specific Use Permit (SUP)</u> for Residential Infill Adjacent to an Established Subdivision on a 0.1450-acre parcel of land identified as Lot 9, Block 111, B. F. Boydston Addition, City of Rockwall, Rockwall County, Texas, zoned Single-Family 7 (SF-7) District, situated within the Southside Neighborhood Residential Overlay (SRO) District, addressed as 711 Lamar Street, and take any action necessary (2nd Reading).
- 5. P2024-022 Consider a request by Chuck Lamping of Engineering Concepts & Design, LP on behalf of Clint Vincent of Bloomfield Homes, LP for the approval of a <u>Final Plat</u> for Phase 2 of the Terracina Estates Subdivision consisting of 94 single-family residential lots on a 31.331-acre tract of land identified as Tract 16 of the J. A. Ramsey Survey, Abstract No. 186, City of Rockwall, Rockwall County, Texas, zoned Planned Development District 82 (PD-82) [Ordinance No. 18-08] for Single-Family 10 (SF-10) District land uses, generally located at the terminus of Guadalupe Drive, Mesa Verde Drive and Oakcrest Drive, and take any action necessary.
- **6.** Consider authorizing the City Manager to execute a purchase order to Cavender Grande Ford in the amount of \$290,118.00 for the purchase of a new brush truck to replace a 20+ year old brush truck, to be funded out of the Fire Equipment Fund Budget upon delivery, and take any action necessary.
- 7. Consider approval of a recommendation from the Hotel Occupancy Tax (HOT) Subcommittee awarding funding for the Rockwall Economic Development Corporation (REDC) Team Texas Economic Summit in the amount of \$10,000 authorizing the City Manager to execute associated contracts, and take any action necessary.
- 8. Consider authorizing the city manager to execute a mutual aid interlocal agreement with the

City of Mesquite for fire protection services, and take any action necessary.

Mayor Johannesen moved to approve the entire Consent Agenda (#s 1, 2, 3, 4, 5, 6, 7, and 8). Councilmember Lewis seconded the motion. The ordinance captions were read as follows:

CITY OF ROCKWALL ORDINANCE NO. <u>24-27</u> SPECIFIC USE PERMIT NO. S-336

AN ORDINANCE OF THE CITY COUNCIL OF THE CITY OF ROCKWALL, TEXAS, AMENDING THE UNIFIED DEVELOPMENT CODE (UDC) [ORDINANCE NO. 20-02] OF THE CITY OF ROCKWALL, ROCKWALL COUNTY, TEXAS, AS PREVIOUSLY AMENDED, SO AS TO GRANT A SPECIFIC USE PERMIT (SUP) FOR RESIDENTIAL INFILL IN AN ESTABLISHED SUBDIVISION TO ALLOW THE CONSTRUCTION OF A SINGLE-FAMILY HOME ON A 0.3620-ACRE PARCEL OF LAND, IDENTIFIED AS LOT 9 OF THE GREENLEE ADDITION, CITY OF ROCKWALL, ROCKWALL COUNTY, TEXAS; AND MORE SPECIFICALLY DESCRIBED AND DEPICTED IN EXHIBIT 'A' OF THIS ORDINANCE; PROVIDING FOR SPECIAL CONDITIONS; PROVIDING FOR A PENALTY OF FINE NOT TO EXCEED THE SUM OF TWO THOUSAND DOLLARS (\$2,000.00) FOR EACH OFFENSE; PROVIDING FOR A SEVERABILITY CLAUSE; PROVIDING FOR A REPEALER CLAUSE; PROVIDING FOR AN EFFECTIVE DATE.

CITY OF ROCKWALL ORDINANCE NO. <u>24-28</u> SPECIFIC USE PERMIT NO. <u>S-337</u>

AN ORDINANCE OF THE CITY COUNCIL OF THE CITY OF ROCKWALL, TEXAS, AMENDING THE UNIFIED DEVELOPMENT CODE (UDC) [ORDINANCE NO. 20-02] OF THE CITY OF ROCKWALL, ROCKWALL COUNTY, TEXAS, AS PREVIOUSLY AMENDED, SO AS TO GRANT A SPECIFIC USE PERMIT (SUP) TO ALLOW SOLAR ENERGY COLLECTOR PANELS ON THE ROOF OF AN EXISTING BUILDING SITUATED ON A FIVE (5) ACRE PARCEL OF LAND IDENTIFIED AS LOT 2, BLOCK A, PARK PLACE BUSINESS CENTRE ADDITION, CITY OF ROCKWALL, ROCKWALL COUNTY, TEXAS; AND MORE SPECIFICALLY DEPICTED AND DESCRIBED IN EXHIBIT 'A' OF THIS ORDINANCE; PROVIDING FOR SPECIAL CONDITIONS; PROVIDING FOR A PENALTY OF FINE NOT TO EXCEED THE SUM OF TWO THOUSAND DOLLARS (\$2,000.00) FOR EACH OFFENSE; PROVIDING FOR A SEVERABILITY CLAUSE; PROVIDING FOR A REPEALER CLAUSE; PROVIDING FOR AN EFFECTIVE DATE.

CITY OF ROCKWALL ORDINANCE NO. <u>24-29</u> SPECIFIC USE PERMIT NO. S-338

AN ORDINANCE OF THE CITY COUNCIL OF THE CITY OF ROCKWALL, TEXAS, AMENDING THE UNIFIED DEVELOPMENT CODE (UDC) [ORDINANCE NO. 20-02] OF THE CITY OF ROCKWALL, ROCKWALL COUNTY, TEXAS, AS PREVIOUSLY AMENDED, SO AS TO GRANT A SPECIFIC USE PERMIT (SUP) FOR RESIDENTIAL INFILL ADJACENT TO AN ESTABLISHED SUBDIVISION TO ALLOW THE CONSTRUCTION OF A SINGLE-FAMILY HOME ON A 0.1450-ACRE PARCEL OF LAND, IDENTIFIED AS LOT 9, BLOCK 111, B. F. BOYDSTUN ADDITION, CITY OF ROCKWALL, ROCKWALL COUNTY, TEXAS; AND MORE SPECIFICALLY DESCRIBED AND DEPICTED IN EXHIBIT 'A' OF THIS ORDINANCE; PROVIDING FOR SPECIAL CONDITIONS; PROVIDING FOR A PENALTY OF FINE NOT TO EXCEED THE SUM OF TWO THOUSAND DOLLARS (\$2,000.00) FOR EACH OFFENSE; PROVIDING

FOR A SEVERABILITY CLAUSE; PROVIDING FOR A REPEALER CLAUSE; PROVIDING FOR AN EFFECTIVE DATE.

The motion to approve passed by a vote of 6 ayes with 1 absence (Thomas).

X. Public Hearing Items

1. **Z2024-028** - Hold a public hearing to discuss and consider a request by David Naylor of Rayburn Electric Cooperative for the approval of an **ordinance** for a *Zoning Change* from Planned Development District 44 (PD-44), Commercial (C) District, and Heavy Commercial (HC) District to Planned Development District 44 (PD-44) for Commercial (C) District and Heavy Commercial (HC) District land uses for a 95.00-acre tract of land identified as Tract 3 of the W. H. Barnes Survey, Abstract No. 26; Lots 6, 7, 8, & 9, Block A, Rayburn Country Addition; Lot 1, Block 1, Helwig Addition; and Lot 1, Block A, Estep Addition, City of Rockwall, Rockwall County, Texas, zoned Commercial (C) District, Heavy Commercial (HC) District, and Planned Development District 44 (PD-44) for Commercial (C) District land uses, situated within the SH-205 Overlay (SH-205 OV) District, generally located in between Mims Road, Sids Road, and S. Goliad Street [SH-205], and take any action necessary (1st Reading).

Planning Director, Ryan Miller provided background information regarding this agenda item. On November 15, 2022, the Planning and Zoning Commission approved a site plan [Case No. SP2022-058] to allow the construction of three (3) buildings, which were added to the Rayburn Electric Cooperative's corporate campus. The building elevations approved with this site plan were amended on July 25, 2023 (Case No. SP2023-023) and November 28, 2023 (Case No. SP2023-045). According to the Rockwall Central Appraisal District (RCAD) currently situated in Area A is the follow: [1] a 15,037 SF office building that was constructed in 2014, [2] a 9,280 SF office building that was constructed in 2018, [3] a 3,563 SF office building that was constructed in 2018, [4] a 26,909 SF storage/warehouse building that was constructed in 2018, [5] a 3,600 SF office building that was constructed in 1986, and [6] a 4,000 SF storage/warehouse building that was constructed in 1986. On June 14, 2024, the applicant -- David Naylor of Rayburn Electric Cooperative -- submitted a development application requesting to change the zoning of the subject property from Planned Development District 44 (PD-44), Heavy Commercial (HC) District, and Commercial (C) District to Planned Development District 44 (PD-44) for Commercial (C) District and Heavy Commercial (HC) District land uses. The applicant has stated that the purpose of the zoning change is create a Planned Development District that allows the land uses necessary to create a corporate campus for the Rayburn Electric Cooperative. The applicant's development standards are intended to maintain conformity with the existing corporate campus and -- as a result -- do not appear to increase the nonconformities that already exist on the site. With this being said, the proposed Planned Development District conforms to the City's code requirements, and only makes deviations to the land uses permitted within each of the areas designated on the Concept Plan. The applicant's proposal appears to be in substantial conformance to many of the policies and goals that relate to commercial/industrial developments; however, a request for a Planned Development District ordinance is a discretionary decision for the City Council pending a recommendation from the Planning and Zoning Commission. On July 9, 2024, the Planning and Zoning Commission approved the zoning change by a vote of 4-0, with Commissioners Deckard and Womble absent and one (1) vacant seat. In addition, staff mailed 128 notices to property owners and occupants within 500-feet of the subject property. Staff also notified the Hickory Ridge, Hickory Ridge East, Meadow Creek Estates, Flagstone Estates, and Lynden Park Homeowner's Associations (HOAs). No notices were received back by staff.

Mayor Johannesen opened the public hearing, asking if anyone would like to come forth and speak at this time. There being no one indicating such, he then closed the Public Hearing.

Councilmember Lewis moved to approve Z2024-028. Mayor Pro Tem Jorif seconded the motion. Councilmembers Lewis and McCallum sought and received various clarifications from Mr. Miller concerning this proposal.

The ordinance caption was read as follows:

CITY OF ROCKWALL ORDINANCE NO. 24-XX

AN ORDINANCE OF THE CITY COUNCIL OF THE CITY OF ROCKWALL, TEXAS, AMENDING PLANNED DEVELOPMENT DISTRICT 44 (PD-44) [ORDINANCE NO.'S 97-28 & 09-03] AND THE UNIFIED DEVELOPMENT CODE [ORDINANCE NO. 20-02] OF THE CITY OF ROCKWALL, AS HERETOFORE AMENDED, SO AS TO CHANGE THE ZONING FROM A HEAVY COMMERCIAL (HC) DISTRICT AND COMMERCIAL (C) DISTRICT TO PLANNED DEVELOPMENT DISTRICT 44 (PD-44) AND FOR THE PURPOSES AMENDING THE CONCEPT PLAN AND **DEVELOPMENT STANDARDS FOR A 90.37-ACRE TRACT OF LAND IDENTIFIED** AS LOTS 6, 7, 8 & 9, BLOCK A, RAYBURN COUNTRY ADDITION; LOT 1, BLOCK 1, HELWIG ADDITION; LOT 1, BLOCK A, ESTEP ADDITION; AND TRACT 3 OF THE W. H. BARNES SURVEY, ABSTRACT NO. 26, CITY OF ROCKWALL, ROCKWALL COUNTY, TEXAS, AND BEING MORE SPECIFICALLY DESCRIBED IN EXHIBIT 'A' AND FURTHER DEPICTED IN EXHIBIT 'B' OF THIS ORDINANCE; PROVIDING FOR SPECIAL CONDITIONS: PROVIDING FOR A PENALTY OF FINE NOT TO EXCEED THE SUM OF TWO THOUSAND DOLLARS (\$2,000.00) FOR EACH OFFENSE; PROVIDING FOR A SEVERABILITY CLAUSE; PROVIDING FOR A REPEALER CLAUSE; PROVIDING FOR AN EFFECTIVE DATE.

The motion to approve the case passed unanimously of those present (6 ayes, 0 nays, and 1 absence (Thomas).

2. Z2024-029 - Hold a public hearing to discuss and consider a request by Ben Lewis for the approval of an **ordinance** for a <u>Specific Use Permit (SUP)</u> for a <u>Detached Garage</u> that exceeds the maximum size and height on a 0.3168-acre parcel of land identified as Lot 3, Block 5, Garner Addition, City of Rockwall, Rockwall County, Texas, zoned Single-Family 10 (SF-10) District, situated within the North SH-205 Overlay (N. SH-205 OV) District, addressed as 911 N. Alamo Street, and take any action necessary **(1st Reading)**.

Mr. Miller, Planning Director shared details of this request, indicating that the applicant is seeking to obtain an SUP for the purpose of constructing a 920 ft. detached garage / accessory building that will be 20 ft. in height in the rear of his residential home. Mr. Miller explained that the proposed structure exceeds the city's maximum allowable size by 285 sq. feet and the maximum allowable height by 5 feet. He went on to explain that staff assessed other accessory buildings / detached garages in this area. While this one does exceed size and height requirements, it will not be very visible to passersby. Staff sent out 103 notices to adjacent property owners and occupants within 500' of the subject property. Staff received back one notice in favor and one notice in opposition.

Mayor Johannesen opened the public hearing, asking if anyone would like to come forth and speak at this time. There being no one indicating such, he then closed the Public Hearing.

Councilmember Lewis moved to approve Z2024-029. Councilmember Moeller seconded the motion.

Mayor Pro Tem Jorif sought and received clarification on an existing structure that's currently located on this portion of the property. He expressed concern that, if the Council approves this request, someone else who lives nearby may come along and want to build an even bigger one at their location in the future. Councilmember McCallum pointed out that the closest neighbor did reply to the zoning notification and expressed having no concerns with the SUP being approved. Following brief, additional comments, the ordinance caption was read as follows:

CITY OF ROCKWALL ORDINANCE NO. <u>24-XX</u> SPECIFIC USE PERMIT NO. S-3XX

AN ORDINANCE OF THE CITY COUNCIL OF THE CITY OF ROCKWALL, TEXAS, AMENDING THE UNIFIED DEVELOPMENT CODE (UDC) [ORDINANCE NO. 20-02] OF THE CITY OF ROCKWALL, ROCKWALL COUNTY, TEXAS, AS PREVIOUSLY AMENDED, SO AS TO GRANT A SPECIFIC USE PERMIT (SUP) FOR A DETACHED GARAGE THAT EXCEEDS THE MAXIMUM SIZE AND HEIGHT ON A 0.3168-ACRE PARCEL OF LAND, IDENTIFIED AS LOT 3, BLOCK 5, GARNER ADDITION, CITY OF ROCKWALL, ROCKWALL COUNTY, TEXAS; AND MORE SPECIFICALLY DESCRIBED AND DEPICTED IN EXHIBIT 'A' OF THIS ORDINANCE; PROVIDING FOR SPECIAL CONDITIONS; PROVIDING FOR A PENALTY OF FINE NOT TO EXCEED THE SUM OF TWO THOUSAND DOLLARS (\$2,000.00) FOR EACH OFFENSE; PROVIDING FOR A SEVERABILITY CLAUSE; PROVIDING FOR A REPEALER CLAUSE; PROVIDING FOR AN EFFECTIVE DATE.

The motion passed by a vote of 5 ayes, 1 nay (Jorif), and 1 absence (Thomas).

3. Z2024-030 - Hold a public hearing to discuss and consider a request by David Bohorquez for the approval of an **ordinance** for a <u>Specific Use Permit (SUP)</u> for <u>Residential Infill Adjacent to an Established Subdivision</u> on a 0.2273-acre parcel of land identified as Lot 5, Block B, Harbor Landing, Phase 2, City of Rockwall, Rockwall County, Texas, zoned Planned Development District 8 (PD-8) for Single-Family 10 (SF-10) District land uses, addressed as 329 Harborview Drive, and take any action necessary **(1st Reading)**.

Planning Director, Ryan Miller provided background information concerning this agenda item. The subject property is addressed as 329 Harborview Drive, and the applicant is seeking approval for an SUP in order to construct a two-story 5,086 square foot residential home. In this case, the applicant is proposing a single-family home that is non-conforming to two (2) standards outlined in the Unified Development Code (UDC). These are as follows:

- (1) Garage Orientation. According to Section 04, Residential Parking, of Article 06, Parking and Loading, of the Unified Development Code (UDC), "(i)n single-family or duplex districts, parking garages must be located at least 20-feet behind the front façade for front entry garages ..." In this case, the proposed garage is located approximately four (4) feet in front of the front façade of the single-family home. When looking at this non-conformity, staff should point out that since the construction range for housing in this phase of the Harbor Landing Subdivision extends from 1992-2021, there are several examples of houses in this area that have a similar garage configuration.
- (2) Roof Pitch. According to Subsection 03.01(A), General Residential District Standards of Article 05, District Development Standards, of the Unified Development Code (UDC), all residential structures shall be constructed with a minimum 3:12 roof pitch. In this case, the

applicant is requesting a single-family home with roof pitches of 1¾:12 and 2:12. Staff should point out that there are other homes in this phase of the Harbor Landing Subdivision with roofs that are similar to the roof design being proposed by the applicant.

Following Mr. Miller's comments, Mayor Johannesen opened the public hearing, asking if anyone would like to come forth and speak at this time. There being no one indicating such, he then closed the Public Hearing.

Councilmember Lewis moved to approve Z2024-030, commenting that the proposed home does match nearby houses. Councilmember Campbell seconded the motion. The ordinance caption was read as follows:

CITY OF ROCKWALL ORDINANCE NO. <u>24-XX</u> SPECIFIC USE PERMIT NO. <u>S-3XX</u>

AN ORDINANCE OF THE CITY COUNCIL OF THE CITY OF ROCKWALL, TEXAS, AMENDING PLANNED DEVELOPMENT DISTRICT 8 (PD-8) [ORDINANCE NO. 23-40] AND THE UNIFIED DEVELOPMENT CODE (UDC) [ORDINANCE NO. 20-02] OF THE CITY OF ROCKWALL, ROCKWALL COUNTY, TEXAS, AS PREVIOUSLY AMENDED, SO AS TO GRANT A SPECIFIC USE PERMIT (SUP) FOR RESIDENTIAL INFILL ADJACENT TO AN ESTABLISHED SUBDIVISION TO ALLOW THE CONSTRUCTION OF A SINGLE-FAMILY HOME ON A 0.2273-ACRE PARCEL OF LAND, IDENTIFIED AS LOT 5, BLOCK B, OF THE HARBOR LANDING, PHASE 2 ADDITION, CITY OF ROCKWALL, ROCKWALL COUNTY, TEXAS; AND MORE SPECIFICALLY DESCRIBED AND DEPICTED IN EXHIBIT 'A' OF THIS ORDINANCE; PROVIDING FOR SPECIAL CONDITIONS; PROVIDING FOR A PENALTY OF FINE NOT TO EXCEED THE SUM OF TWO THOUSAND DOLLARS (\$2,000.00) FOR EACH OFFENSE; PROVIDING FOR A SEVERABILITY CLAUSE; PROVIDING FOR A REPEALER CLAUSE; PROVIDING FOR AN EFFECTIVE DATE.

The motion to approve passed by a vote of 6 ayes, 0 nays, and 1 absence (Thomas).

XI. Adjournment

KRISTY TEAGUE, CITY SECRETARY

Mayor Johannesen adjourned the meeting at 6:39 p.m.

	PASSED	AND	APPROVED	BY TH	E CITY	COUNCIL	OF	THE	CITY	OF	ROCKV	VALL,	TEXAS	ON	THIS
5 th DAY	OF AUG	<u>UST, 2</u>	2024.												
							-	TRAC	E JOH	IAN	NESEN,	MAY	OR		
ATTEST	:														

385 S. GOLIAD STREET • ROCKWALL, TX 75087 PHONE: (972) 771-7745 • EMAIL: PLANNING@ROCKWALL.COM

TO: Mayor and City Council

DATE: August 5, 2024

APPLICANT: Brian Berry; PR BBS, LLC

CASE NUMBER: P2024-026; Final Plat for Lot 1, Block A, Vigor Way Plaza Addition

SUMMARY

Consider a request by Brian Berry of PR BBS, LLC for the approval of a <u>Final Plat</u> for Lot 1, Block A, Vigor Way Plaza Addition being a 1.74-acre parcel of land identified as Lot 1, Block A, BW Plus Executive Residency Addition, City of Rockwall, Rockwall County, Texas, zoned Commercial (C) District, situated within the IH-30 Overlay (IH-30 OV) District, addressed as 550 E. IH-30, and take any action necessary.

PLAT INFORMATION

- ☑ <u>Purpose.</u> The applicant is requesting approval of a <u>Final Plat</u> for a 1.74-acre parcel of land (i.e. Lot 1, Block A, Vigor Way Plaza Addition) for the purpose of establishing the required easements for the development of a two (2)-story Office Building on the subject property.
- ☑ Background. The subject property was annexed on November 7, 1960 by Ordinance No. 60-04 [Case No A1960-004]. At the time of annexation, the subject property was zoned Agricultural (AG) District. According to the January 3, 1972 Historic Zoning Map, at some point between the time of annexation and January 3, 1972, the subject property was rezoned from Agricultural (AG) District to a Commercial (C) District. On August 4 2008, the City Council approved a Specific Use Permit (SUP) by Ordinance No. 08-37 [Case No. Z2008-013] to allow a Hotel in a Commercial (C) District and to allow a Building Greater than 36-feet in Height within the Scenic Overlay (SO) District. On October 14, 2008, the Planning and Zoning Commission approved a site plan [Case No. SP2008-029] for a four (4)-story hotel on the subject property. On July 6, 2009, the City Council approved a replat [Case No. P2009-013] to establish the necessary easements for the four (4)-story hotel. Ultimately, this Specific Use Permit (SUP) and site plan expired in accordance with the requirements of the Unified Development Code (UDC). On March 3, 2017, the City Council approved another Specific Use Permit (SUP) [Ordinance No. 17-12; S-163] to allow for a Hotel/Residency Hotel in a Commercial (C) District and to allow a Building Greater than 36-feet in Height within the Scenic Overlay (SO) District. Following this approval, the Planning and Zoning Commission approved a site plan [Case No. SP2017-019] for the Hotel on August 25, 2017; however, the Hotel was never constructed, and the Specific Use Permit (SUP) and site plan expired on August 25, 2019. On March 12, 2024, the Planning and Zoning Commission approved a site plan [Case No. SP2024-004] for a two (2)story Office Building on the subject property.
- ☑ Conformance to the Subdivision Ordinance. The surveyor has completed the majority of the technical revisions requested by staff, and this Final Plat -- conforming to the requirements for plats as stipulated by the Subdivision Ordinance in the Municipal Code of Ordinances -- is recommended for conditional approval pending the completion of final technical modifications and submittal requirements.
- ☑ <u>Conditional Approval.</u> Conditional approval of this <u>Final Plat</u> by the City Council shall constitute approval subject to the conditions stipulated in the <u>Conditions of Approval</u> section below.
- ☑ With the exception of the items listed in the *Conditions of Approval* section of this case memo, this plat is in substantial compliance with the requirements of the *Subdivision Ordinance* in the Municipal Code of Ordinances.

CONDITIONS OF APPROVAL

If the City Council chooses to approve the <u>Final Plat</u> for Lot 1, Block A, Vigor Way Plaza Addition, staff would propose the following conditions of approval:

- (1) All technical comments from City Staff (i.e. Engineering, Planning and Fire Department) shall be addressed prior to the filing of this *Final Plat*; and,
- (2) Any construction resulting from the approval of this <u>Final Plat</u> shall conform to the requirements set forth by the Unified Development Code (UDC), the International Building Code (IBC), the Rockwall Municipal Code of Ordinances, city adopted engineering and fire codes and with all other applicable regulatory requirements administered and/or enforced by the state and federal government.

PLANNING AND ZONING COMMISSION

On July 30, 2024, the Planning and Zoning Commission approved a motion to recommend approval of the *Final Plat* by a vote of 5-0, with Commissioner Hustings absent and one (1) seat open.

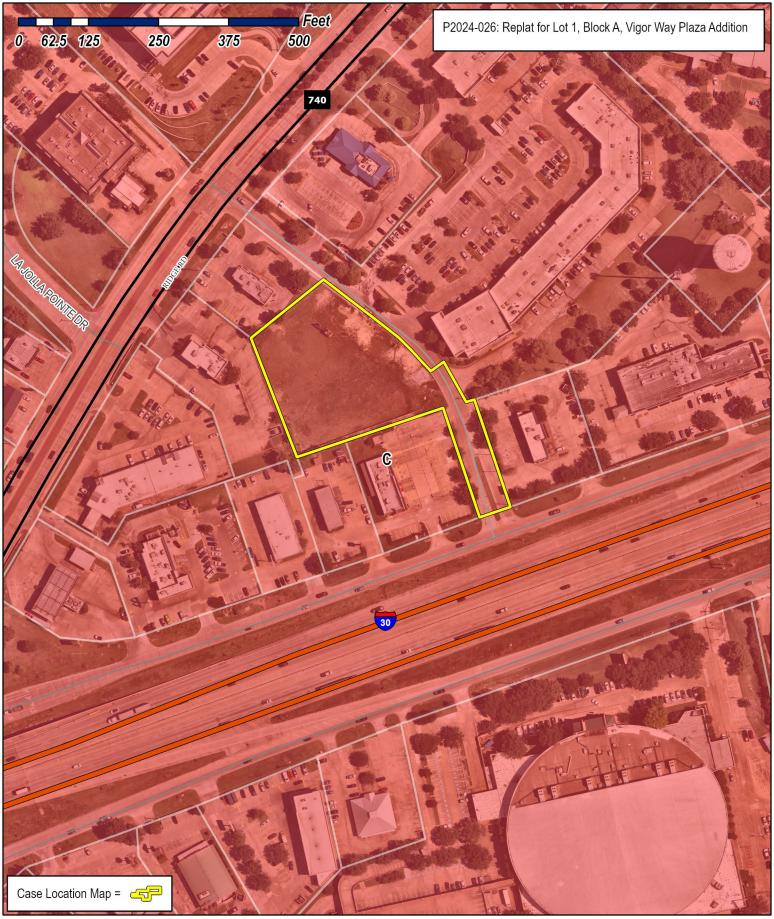


DEVELOP NT APPLICATION
City of Rockwall
Planning and Zoning Department
385 S. Goliad Street

	PLANNING & Z.LG CASE NO.
	NOTE: THE APPLICATION IS NOT CONSIDERED ACCEPTED BY THE CITY UNTIL THE PLANNING DIRECTOR AND CITY ENGINEER HAVE SIGNED BELOW.
1	DIRECTOR OF PLANNING:

	Rockwall, Texas	/508/	CITYE	NGINEER:		AND THE		
PLEASE CHECK THE AI	PPROPRIATE BOX BELO	N TO INDICATE THE TYPE (OF DEVELOPMENT REQU	JEST (SELECT ONL	Y ONE BOXJ			
☐ PRELIMINARY PL ☐ FINAL PLAT (\$300.00 ☐ REPLAT (\$300.00 ☐ AMENDING OR M ☐ PLAT REINSTATE	100.00 + \$15.00 ACRE) ¹ -AT (\$200.00 + \$15.00 ACI 0.00 + \$20.00 ACRE) ¹ + \$20.00 ACRE) ¹ INOR PLAT (\$150.00) EMENT REQUEST (\$100.0	,	☐ SPECIFIC USE ☐ PD DEVELOPM OTHER APPLICA ☐ TREE REMOVE ☐ VARIANCE RE	NGE (\$200.00 + \$15. E PERMIT (\$200.00 - MENT PLANS (\$200. TION FEES:	+\$15.00 ACR .00 +\$15.00 A	ACRE) 1		
SITE PLAN APPLICA SITE PLAN (\$250. AMENDED SITE F	00 + \$20.00 ACRE) 1	SCAPING PLAN (\$100.00)	1: IN DETERMINING THE PER ACRE AMOUNT. FO 1: A \$1,000.00 FEE WIL	NOTES: 1. IN DETERMINING THE FEE, PLEASE USE THE EXACT ACREAGE WHEN MULTIPLYING BY THE PER ACRE AMOUNT. FOR REQUESTS ON LESS THAN ONE ACRE, ROUND UP TO ONE (1) ACRE. 2. A \$1,000.00 FEE WILL BE ADDED TO THE APPLICATION FEE FOR ANY REQUEST THAT INVOLVES CONSTRUCTION WITHOUT OR NOT IN COMPLIANCE TO AN APPROVED BUILDING PERMIT.				
PROPERTY INFO	RMATION [PLEASE PRI	NT]						
ADDRESS		Vicion Way						
SUBDIVISION		Form & Suites		LOT	1	BLOCK	A	
GENERAL LOCATION	Vigor War	1						
ZONING, SITE PLA	0	INFORMATION [PLEAS	SE PRINT]					
CURRENT ZONING	62		CURRENT USE	VAZAN	T			
PROPOSED ZONING			PROPOSED USE	OFFICE				
ACREAGE	1.74	LOTS [CURRENT	1	LOTS [PF	ROPOSED]	1		
REGARD TO ITS AF		S BOX YOU ACKNOWLEDGE T AILURE TO ADDRESS ANY OF						
OWNER/APPLICA	NT/AGENT INFORM	ATION [PLEASE PRINT/CH	ECK THE PRIMARY CONTA	ACT/ORIGINAL SIGNA	TURES ARE R	(EQUIRED)		
W OWNER	PRBBS	,uc	☐ APPLICANT				Militar .	
CONTACT PERSON		evry	CONTACT PERSON					
ADDRESS	2 ESSE	x JCT	ADDRESS					
CITY STATE & ZIP	Houth.	Tx 75032	CITY STATE & 7ID					
PHONE		3-5976	PHONE					
E-MAIL	Phenena	lonefirm,						
NOTARY VERIFICA BEFORE ME, THE UNDERS STATED THE INFORMATION	IGNED AUTHORITY, ON THE	S DAY PERSONALLY APPEARE BE TRUE AND CERTIFIED THE	Brian Ber	ny	_[OWNER]	THE UNDERS	SIGNED, WHO	
INFORMATION CONTAINED	TO COVER THE 20 24 BY SIGN WITHIN THIS APPLICATION	RPOSE OF THIS APPLICATION; AL COST OF THIS APPLICATION, HA NING THIS APPLICATION. I AGRE TO THE PUBLIC. THE CITY IS FSUCH REPRODUCTION IS ASSO	S BEEN PAID TO THE CITY O TE THAT THE CITY OF ROCK ALSO AUTHORIZED AND F	OF ROCKWALL ON THIS KWALL (I.E. "CITY") IS A PERMITTED TO REPRI	THE	ND PERMITTE	DAY OF	
GIVEN UNDER MY HAND AI	ND SEAL OF OFFICE ON THI	STHE 19th DAY OF JU	1 2024	E.	18	AMBER L Notary Pu	ublic	
	OWNER'S SIGNATURE	8.3	THE GLESSIA		-37	STATE OF T	6530	
NOTARY PUBLIC IN AND FO	OR THE STATE OF TEXAS	Mushing	le l	MY COMMISSI		zomm, Exp., Ap	XII 19, 2027	

DEVELOPMENT APPLICATION • CITY OF ROCKWALL • 385 SOUTH GOLIAD STREET • ROCKWALL, TX 75087 • [P] [972] 771-7745



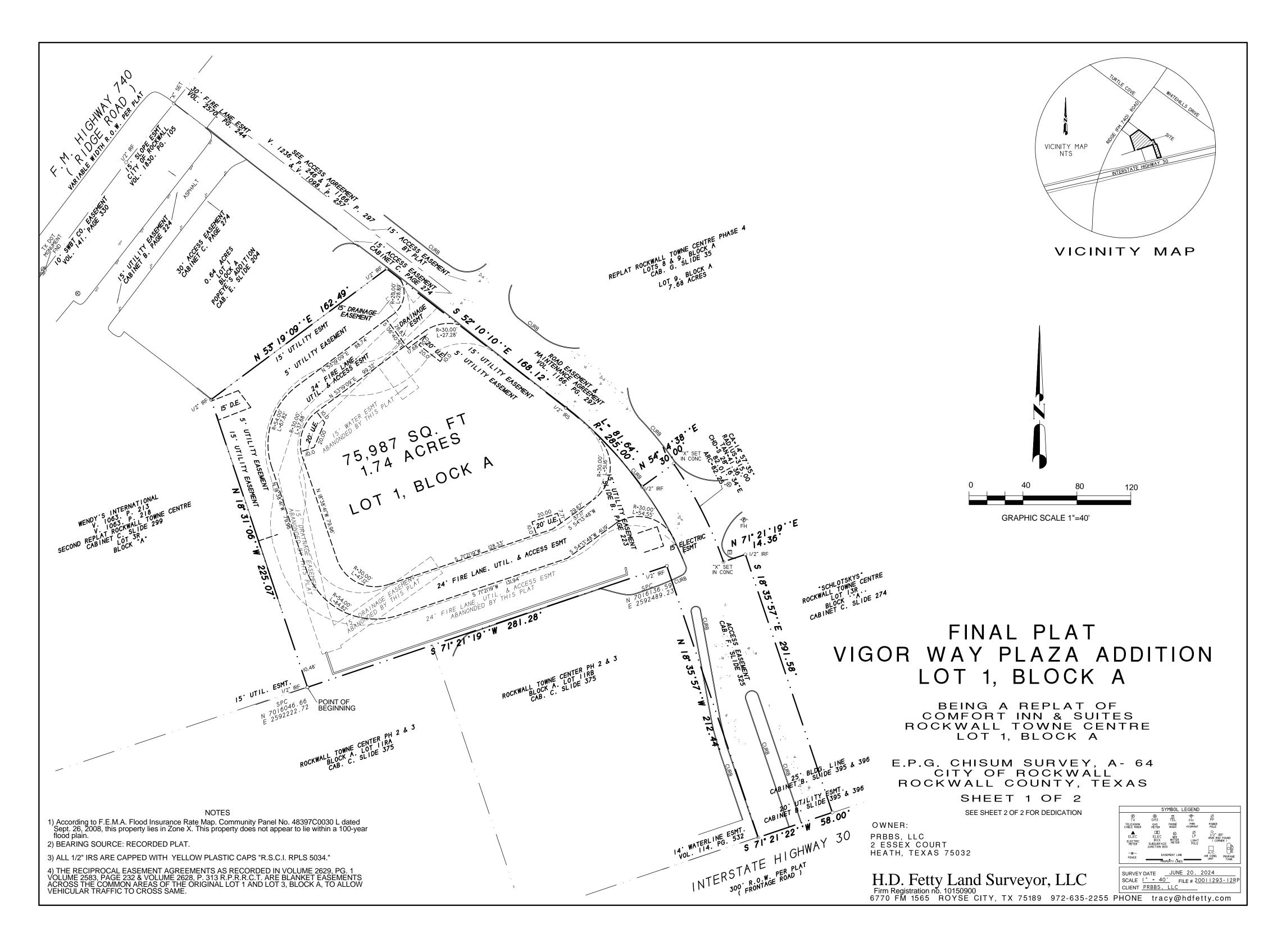


City of Rockwall Planning & Zoning Department 385 S. Goliad Street Rockwall, Texas 75087

(P): (972) 771-7745 (W): www.rockwall.com

The City of Rockwall GIS maps are continually under development and therefore subject to change without notice. While we endeavor to provide timely and accurate information, we make no guarantees. The City of Rockwall makes no warranty, express or implied, including warranties of merchantability and fitness for a particular purpose. Use of the information is the sole responsibility of the user.





OWNER'S CERTIFICATE

(Public Dedication)

STATE OF TEXAS

COUNTY OF ROCKWALL

WHEREAS, PRBBS, LLC BEING the Owners of a tract of land in the County of Rockwall, State of Texas, said tract being described as follows:

All that certain lot, tract or parcel of land situated in the E.P. GAINES CHISUM SURVEY, ABSTRACT NO. 64, City of Rockwall, Rockwall County, Texas, and being Lot 1, Block A, COMFORT INN & SUITES, ROCKWALL TOWN CENTRE, an Addition to the City of Rockwall, Texas, according to the Plat thereof recorded in Cabinet H, Slide 25 of the Plat Records of Rockwall County, Texas and being more particularly

BEGINNING at a 1/2" iron rod found for corner at the West most Southwest corner of said Lot 1, Block A, and being at the East Southeast corner of Lot 3R, Block A of SECOND REPLAT ROCKWALL TOWNE CENTRE, an Addition to the City of Rockwall, Texas, according to the Plat thereof recorded in Cabinet C, Slide 299 of the Plat Records of Rockwall County, Texas;

THENCE N. 18 deg. 31 min. 06 sec. W. along the northeast line of Lot 3R, Block A, a distance of 225.07 feet to a 1/2" iron rod with yellow plastic cap stamped "R.S.C.I. RPLS 5034" found for corner at an angle point at the South most corner of Lot 1, Block A, POPEYE'S ADDITION, an Addition to the City of Rockwall, Texas, according to the plat thereof recorded in Cabinet E, Slide 204, of the Plat Records of Rockwall County,

THENCE N. 53 deg. 19 min. 09 sec. E. a distance of 162.49 feet to a 1/2" iron rod with yellow plastic cap stamped "R.S.C.I. RPLS 5034" found for corner in the Southwest line of a 15' access easement per plat recorded in Cabinet C, Slide 274;

THENCE S. 52 deg. 10 min. 10 sec. E. along the Southwest line of said 15' access easement, a distance of 168.12 feet to a 1/2" iron rod with yellow plastic cap stamped "R.S.C.I. RPLS 5034" found for corner;

THENCE in a Southeasterly direction along a curve to the right having a central angle of 16 deg. 24 min. 46 sec., a radius of 285.00 feet, a tangent of 41.10 feet, a chord of S. 43 deg. 57 min. 45 sec. E., 81.36 feet, along said 15' access easement, an arc distance of 81.64 feet to a 1/2" iron rod with yellow plastic cap stamped "R.S.C.I. RPLS 5034" found for corner:

THENCE N. 54 deg. 14 min. 35 sec. E. a distance of 30.00 feet to an "X" chisled in concrete for corner;

THENCE in a Southeasterly direction along a curve to the right having a central angle of 14 deg. 57 min. 35 sec., a radius of 315.00 feet, a tangent of 41.36 feet, a chord of S. 28 deg. 16 min. 34 sec. E., 82.01 feet, along said 15' access easement, an arc distance of 82.25 feet to an "X" chisled in concrete for corner;

THENCE N. 71 deg. 21 min. 19 sec. E. a distance of 14.36 feet to a 1/2" iron rod found for corner;

THENCE S. 18 deg. 35 min. 57 sec. E. a distance of 291.58 feet to a P-K nail found in concrete for corner in the Northwest right-of-way line of Interstate Highway 30;

THENCE S. 71 deg. 21 min. 22 sec. W. along said right-of-way line, a distance of 58.00 feet to an "X" found

THENCE N. 18 deg. 35 min. 57 sec. W. a distance of 212.44 feet to a "X" found in concrete for corner;

THENCE S. 71 deg. 21 min. 19 sec. W. at 13.12 feet pass a 1/2" iron rod found for corner at an inner corner of said Lot 1, Block A, and continuing along the Southeast line of said Lot 1, a total distance of 281.28 feet to the POINT OF BEGINNING and containing 1.74 acres or 75,987 square feet of land.

NOW, THEREFORE, KNOW ALL MEN BY THESE PRESENTS: STATE OF TEXAS

COUNTY OF ROCKWALL

We the undersigned owner of the land shown on this plat, and designated herein as VIGOR WAY PLAZA ADDITION, LOT 1, BLOCK A, an Addition to the City of Rockwall, Texas, and whose name is subscribed hereto, hereby dedicate to the use of the public forever all streets, alleys, parks, water courses, easements and public places thereon shown on the purpose and consideration therein expressed. I further certify that all other parties who have a mortgage or lien interest in the subdivision have been notified and signed this plat.

We understand and do hereby reserve the easement strips shown on this plat for the purposes stated and for the mutual use and accommodation of all utilities desiring to use or using same.

We also understand the following;

- No buildings shall be constructed or placed upon, over, or across the utility
- 2. Any public utility shall have the right to remove and keep removed all or part of any buildings, fences, trees, shrubs, or other growths or improvements which in any way endanger or interfere with construction, maintenance or efficiency of their respective system on any of these easement strips; and any public utility shall at all times have the right of ingress or egress to, from and upon the said easement strips for purpose of construction, reconstruction, inspecting, patrolling, maint aining, and either adding to or removing all or part of their respective system without the pecessity of at any time, procuring the permission of anyone. respective system without the necessity of, at any time, procuring the permission of anyone
- 3. The City of Rockwall will not be responsible for any claims of any nature resulting from or occasioned by the establishment of grade of streets in the subdivision.
- 4. The developer and subdivision engineer shall bear total responsibility for storm drain improvements.
- 5. The developer shall be responsible for the necessary facilities to provide drainage patterns and drainage controls such that properties within the drainage area are not adversely affected by storm drainage from the development.
- 6. No house dwelling unit, or other structure shall be constructed on any lot in this addition by the owner or any other person until the developer and/or owner has complied with all requirements of the Subdivision Regulations of the City of Rockwall regarding improvements with respect to the entire block on the street or streets on which property abuts, including the actual installation of streets with the required base and paving, curb and gutter, water and sewer, drainage structures, sto rm structures, storm sewers, and alleys, all according to the specifications of the City of Rockwall; or

Until an escrow deposit, sufficient to pay for the cost of such improvements, as determined by the city's engineer and/or city administrator, computed on a private commercial rate basis, has been made with the city secretary, accompanied by an agreement signed by the developer and/or owner, authorizing the city to make such improvements at prevailing private commercial rates, or have the same made by a contractor and pay for the same out of the escrow deposit, should the developer an d/or owner fail or refuse to install the required improvements within the time stated in such written agreement, but in no case shall the City be obligated to make such improvements itself. Such deposit may be used by the owner and/or developer as p rogress payments as the work progresses in making such improvements by making certified requisitions to the city secretary, supported by evidence of work done; or

Until the developer and/or owner files a corporate surety bond with the city secretary in a sum equal to the cost of such improvements for the designated area, guaranteeing the installation thereof within the time stated in the bond, which time shall be fixed by the city council of the City of Rockwall.

We further acknowledge that the dedications and/or exaction's made herein are proportional to the impact of the subdivision upon the public services required in order that the development will comport with the present and future growth needs of the City; We, our successors and assigns hereby waive any claim, damage, or cause of action that we may have as a result of the dedication of exaction's made herein.

PRBBS, LLC

By: BRIAN BERRY

STATE OF TEXAS COUNTY OF ROCKWALL

Before me, the undersigned authority, on this day personally appeared BRIAN BERRY known to me to be the person whose name is subscribed to the foregoing instrument, and acknowledged to me that he executed the same for the purpose and consideration therein stated.

Given upon my hand and seal of office this _____day of ____

Notary Public in and for the State of Texas

My Commission Expires:

SURVEYOR'S CERTIFICATE

NOW, THEREFORE KNOW ALL MEN BY THESE PRESENTS:

THAT I, Harold D. Fetty, III, R.P.L.S. No. 5034, do hereby certify that I prepared this plat from an actual and accurate survey of the land, and that the corner monuments shown thereon were properly placed under my personal supervision.

Harold D. Fetty, III Registered Professional Land Surveyor No. 5034 5034

NOTE: It shall be the policy of the City of Rockwall to withhold issuing building permits until all streets, water, sewer and storm drainage systems have been accepted by the City. The approval of a plat by the City does not constitute any representation, assurance or guarantee that any building within such plat shall be approved, authorized or permit therefore issued, nor shall such approval constitute any representation, assurance or guarantee by the City of the adequacy and availability for water for personal use and fire protection within such plat, as required under Ordinance 83-54.

RECOMMENDED FOR FINAL APPROVAL Planning and Zoning Commission Date APPROVED I hereby certify that the above and foregoing plat of VIGOR WAY PLAZA ADDITION, LOT 1, BLOCK A, an addition to the City of Rockwall, Texas, an addition to the City of Rockwall, Texas, was approved by the City Council of the City of Rockwall on the ____ day of ______, 2024. This approval shall be invalid unless the approved plat for such addition is recorded in the office of the County Clerk of Rockwall, County, Texas, within one hundred eighty (180) days from said date of final approval. Said addition shall be subject to all the requirements of the Subdivision Regulations of the City of Rockwall. WITNESS OUR HANDS, this day of City Secretary City of Rockwall Mayor, City of Rockwall City Engineer Date

FINAL PLAT VIGOR WAY PLAZA ADDITION LOT 1, BLOCK A

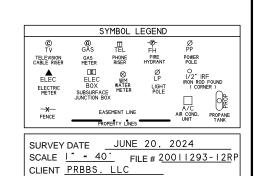
BEING A REPLAT OF COMFORT INN & SUITES ROCKWALL TOWNE CENTRE LOT 1, BLOCK A

E.P.G. CHISUM SURVEY. A- 64 CITY OF ROCKWALL ROCKWALL COUNTY, TEXAS

SHEET 2 OF 2

OWNER: PRBBS. LLC 2 ESSEX COURT HEATH, TEXAS 75032

H.D. Fetty Land Surveyor, LLC Firm Registration no. 10150900



CITY OF ROCKWALL

ORDINANCE NO. 24-30

AN ORDINANCE OF THE CITY COUNCIL OF THE CITY OF ROCKWALL, TEXAS, AMENDING PLANNED DEVELOPMENT DISTRICT 44 (PD-44) [ORDINANCE NO.'S 97-28 & 09-03] AND THE UNIFIED DEVELOPMENT CODE [ORDINANCE NO. 20-02] OF THE CITY OF ROCKWALL, AS HERETOFORE AMENDED, SO AS TO CHANGE THE ZONING FROM A HEAVY COMMERCIAL (HC) DISTRICT AND COMMERCIAL (C) **DISTRICT TO PLANNED DEVELOPMENT DISTRICT 44 (PD-44)** AND FOR THE PURPOSES AMENDING THE CONCEPT PLAN AND DEVELOPMENT STANDARDS FOR A 90.37-ACRE TRACT OF LAND IDENTIFIED AS LOTS 6, 7, 8 & 9, BLOCK A, RAYBURN COUNTRY ADDITION; LOT 1, BLOCK 1, HELWIG ADDITION; LOT 1, BLOCK A, ESTEP ADDITION; AND TRACT 3 OF THE W. H. BARNES SURVEY, ABSTRACT NO. 26, CITY OF ROCKWALL, ROCKWALL COUNTY, TEXAS, AND BEING MORE SPECIFICALLY DESCRIBED IN EXHIBIT 'A' AND FURTHER DEPICTED IN EXHIBIT 'B' OF THIS ORDINANCE; PROVIDING FOR SPECIAL CONDITIONS; PROVIDING FOR A PENALTY OF FINE NOT TO EXCEED THE SUM OF TWO THOUSAND DOLLARS (\$2,000.00) FOR EACH OFFENSE: PROVIDING FOR A SEVERABILITY CLAUSE; PROVIDING FOR A REPEALER CLAUSE; PROVIDING FOR AN EFFECTIVE DATE.

WHEREAS, the City has received a request from David Naylor of Rayburn Electric Cooperative for the approval of a *Zoning Change* from a Heavy Commercial (HC) District and Commercial (C) District to Planned Development District 44 (PD-44) and for the purposes of amending the concept plan and development standards contained within Planned Development District 44 (PD-44) [*Ordinance No.'s* 97-28 & 09-03] for a 90.37-acre tract of land identified as Lots 6, 7, 8 & 9, Block A, Rayburn Country Addition; Lot 1, Block 1, Helwig Addition; Lot 1, Block A, Estep Addition; and Tract 3 of the W. H. Barnes Survey, Abstract No. 26, City of Rockwall, Rockwall County, Texas, zoned Commercial (C) District, Heavy Commercial (HC) District, and Planned Development District 44 (PD-44) for Commercial (C) District land uses, situated within the SH-205 Overlay (SH-205 OV) District, bounded by SH-205 to the east, Sids Road to the north, and Mims Road south and west, and more fully described in *Exhibit 'A'* and depicted in *Exhibit 'B'* of this ordinance, which hereinafter shall be referred to as the *Subject Property* and incorporated by reference herein; and

WHEREAS, the Planning and Zoning Commission of the City of Rockwall and the governing body of the City of Rockwall in compliance with the laws of the State of Texas and the ordinances of the City of Rockwall have given the requisite notices by publication and otherwise, and have held public hearings and afforded a full and fair hearing to all property owners generally and to all persons interested in and situated in the affected area, and in the vicinity thereof, and the governing body in the exercise of its legislative discretion, has concluded that Planned Development District 44 (PD-44) [Ordinance No.'s 97-28 & 09-03] and the Unified Development Code [Ordinance No. 20-02] should be amended as follows:

NOW, THEREFORE, BE IT ORDAINED BY THE CITY COUNCIL OF THE CITY OF

Z2024-028: PD-44 Ordinance No. 24-30; PD-44 Page 1 City of Rockwall, Texas

ROCKWALL, TEXAS:

- **SECTION 1.** That the approval of this ordinance shall supersede all requirements stipulated in *Ordinance No.'s* 97-28 & 09-03;
- **SECTION 2.** That the *Subject Property* shall be used only in the manner and for the purposes authorized by this Planned Development District Ordinance and the Unified Development Code [*Ordinance No. 20-02*] of the City of Rockwall as heretofore amended, as amended herein by granting this zoning change, and as may be amended in the future;
- **SECTION 2.** That development of the *Subject Property* shall generally be in accordance with the *Concept Plan*, depicted in *Exhibit 'C'* of this ordinance, attached hereto and incorporated herein by reference as *Exhibit 'C'*, which is deemed hereby to be a condition of approval of the amended zoning classification for the *Subject Property*;
- **SECTION 3.** That development of the *Subject Property* shall generally be in accordance with the *Development Standards*, outlined in *Exhibit 'D'* of this ordinance, attached hereto and incorporated herein by reference as *Exhibit 'D'*, which is deemed hereby to be a condition of approval of the amended zoning classification for the *Subject Property*;
- **SECTION 4.** That the official zoning map of the City be corrected to reflect the changes in the zoning described herein;
- **SECTION 5.** That any person, firm, or corporation violating any of the provisions of this ordinance shall be deemed guilty of a misdemeanor and upon conviction shall be punished by a penalty of fine not to exceed the sum of *TWO THOUSAND DOLLARS* (\$2,000.00) for each offense and each and every day such offense shall continue shall be deemed to constitute a separate offense;
- **SECTION 6.** That if any section, paragraph, or provision of this ordinance or the application of that section, paragraph, or provision to any person, firm, corporation or situation is for any reason judged invalid, the adjudication shall not affect any other section, paragraph, or provision of this ordinance or the application of any other section, paragraph or provision to any other person, firm, corporation or situation, nor shall adjudication affect any other section, paragraph, or provision of the Unified Development Code, and the City Council declares that it would have adopted the valid portions and applications of the ordinance without the invalid parts and to this end the provisions for this ordinance are declared to be severable;
- **SECTION 7.** The standards in this ordinance shall control in the event of a conflict between this ordinance and any provision of the Unified Development Code or any provision of the City Code, ordinance, resolution, rule, regulation, or procedure that provides a specific standard that is different from and inconsistent with this ordinance. References to zoning district regulations or other standards in the Unified Development Code (*including references to the Unified Development Code [UDC]*), and references to overlay districts, in this ordinance or any of the Exhibits hereto are those in effect on the date this ordinance was passed and approved by the City Council of the City of Rockwall, Texas;
- **SECTION 8.** That this ordinance shall take effect immediately from and after its passage:

PASSED AND APPROVED BY THE CITY COUNCIL OF THE CITY OF ROCKWALL, TEXAS, THIS THE 5^{TH} DAY OF <u>AUGUST</u>, 2024.

ATTEST:	Trace Johannessen, Mayor
Kristy Teague, City Secretary	
APPROVED AS TO FORM:	
Frank J. Garza, City Attorney	

1st Reading: July 15, 2024

2nd Reading: August 5, 2024

Exhibit 'A' Legal Description

BEING 90.37 acres of land situated in Abstract 26, William N. Barnes Survey in the County of Rockwall, Texas and being more particularly described by metes and bounds as follows:

BEGINNING at the Westernmost corner of the Rayburn Country Addition, Block A, Lot 9 (2019), NAD83 Texas State Plane GPS Coordinate (Grid): E 2598018.94, N 7014699.27-feet;

- 1 THENCE North 45°-09'-40" East, along the Southern Right of Way of Sids Road, a distance of 1166.39-feet to a corner;
- 2 THENCE South 45°-09'-07" East, following the boundary of the Pott Shrigley Addition (RCAD Account # 47004), a distance of 338.73-feet to a corner;
- 3 *THENCE* North 45°-09'-13" East, continuing along said boundary, a distance of 247.63-feet to a corner;
- 4 THENCE North 45°-02'-39" West, a distance of 338.69-feet to a corner;
- 5 THENCE North 45°-09'-41" East, a distance of 59.41-feet to a corner;
- 6 THENCE South 46°-05'-37" East, a distance of 10.654-feet for a corner;
- 7 THENCE North 44°-07'-04" East, following the boundary of the Helwig Addition (RCAD Account # 44046), a distance of 794.409-feet to a corner;
- 8 THENCE South 29°-54'-19" East, continuing along said boundary a distance of 734.37-feet to a corner;
- 9 THENCE South 30°-01'-35" East, along the West Right of Way of South Goliad St. (State Highway 205), a distance of 284.635-feet to a point;
- 10 THENCE South 30°-01'-35" East, continuing along said Right of Way, a distance of 297.94-feet to a point;
- 11 THENCE South 30°-01'-35" East, a distance of 449.71-feet to the beginning of a curve;
- 12 THENCE along said curve to the left having an angle of 09°-34'-15" and a radius of 5789.71-feet with a chord distance of 966.01-feet and a chord bearing of South 34°-48'-42" East, to the beginning of a curve:
- 13 THENCE along said curve to the right having an angle of 129°-16'-39" and a radius of 40.00-feet with a chord distance of 72.29-feet and a chord bearing of South 25°-02'-31" West, to a point;
- 14 *THENCE* South 89°-40'-52" West, along the North Right of Way of Mims Rd, a distance of 366.51-feet to a point;
- 15 *THENCE* South 89°-40'-52" West, continuing along said Right of Way, a distance of 849.66-feet to a point;
- 16 THENCE North 88°-36'-16" West, a distance of 1129.63-feet to the beginning of a curve;
- 17 THENCE along said curve to the right having an angle of 46°-17'-43" and a radius of 417.50-feet with a chord distance of 328.24-feet and a chord bearing of North 65°-27'-24" West, to a point;
- 18 THENCE North 42°-18'-34" West, a distance of 364.963-feet to a corner;
- 19 *THENCE* North 43°-30'-55" East, following the boundary of Abstract 26, Tract 3-7, a 1.5-acre tract (RCAD Account # 26918), a distance of 70.203-feet to a point;
- 20 THENCE North 45°-33'-50" East, continuing along said boundary, a distance of 99.73-feet to a corner;
- 21 THENCE North 45°-07'-43" West, a distance of 338.235-feet, to the POINT OF BEGINNING AND CONTAINING 90.37 acres of land (3,936,502.92 square-feet) more or less.

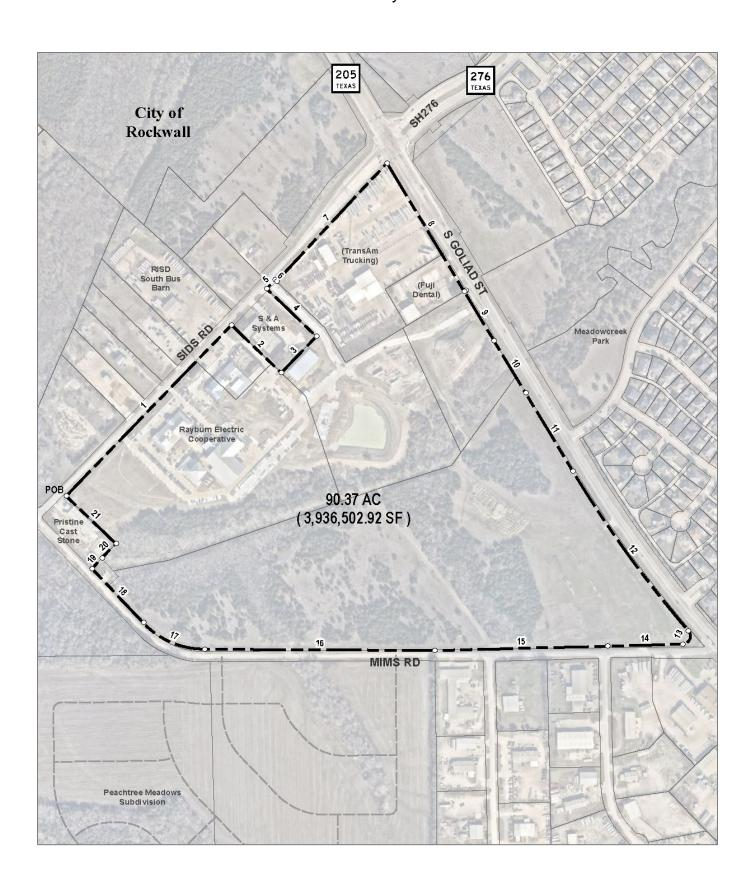
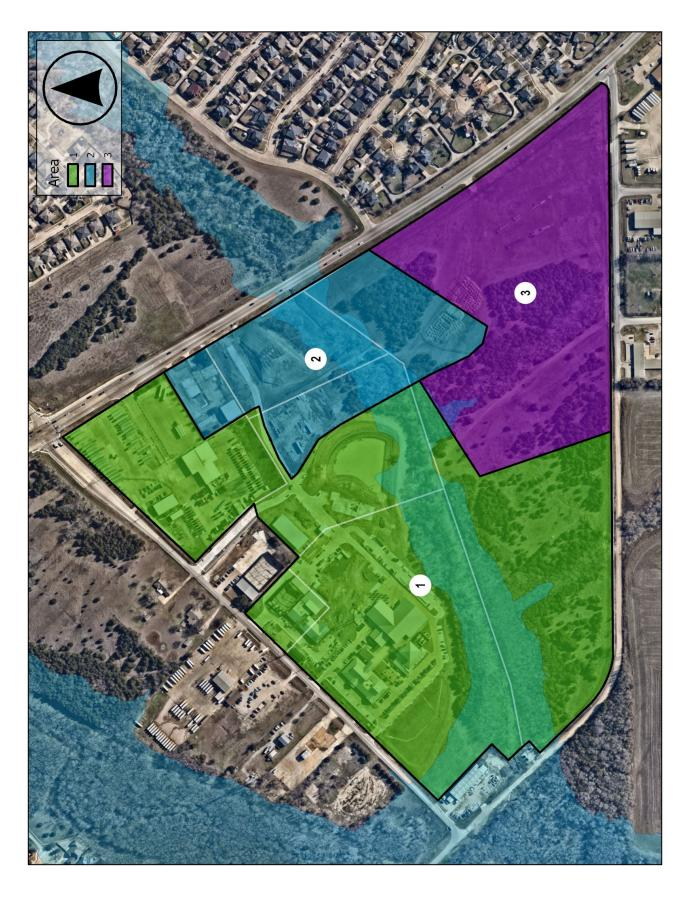


Exhibit 'C' Concept Plan



Z2024-028: PD-44 Ordinance No. 24-30; PD-44

Page 6

Development Standards

(A) PURPOSE.

The purpose of this Planned Development District ordinance is to provide flexible design standards to accommodate a commercial campus for the Rayburn Electric Cooperative that incorporates unique architecture and land uses that are otherwise not permitted in the Commercial (C) and Heavy Commercial (HC) Districts. These land uses include the existing offices and warehouse space, future amenities for employees and their guests (e.g. a private indoor gun range and recreation area), and community spaces (e.g. recreational fields, soccer complex, playgrounds, etc.).

(B) GENERAL STANDARDS FOR ALL AREAS.

- <u>Development Review Process</u>. All development proposed for the <u>Subject Property</u> shall require site plan approval in accordance with the requirements and procedures of Article 11, <u>Development Applications and Review Procedures</u>, of the Unified Development Code (UDC).
- (2) <u>Development Standards</u>. In addition to the standards stipulated for the underlying zoning district, *Areas 1, 2, & 3 -- as depicted in Exhibit 'C' of this ordinance --* shall be subject to the requirements of Subsection 06.02, *General Overlay District Standards*, of Article 05, *District Development Standards*, of the Unified Development Code (UDC).
- (3) <u>Permitted Uses</u>. Unless specifically provided for by this Planned Development District ordinance, the land uses permitted within *Areas 1, 2, & 3 -- as depicted in Exhibit 'C' of this ordinance --* shall be determined by the underlying zoning district and additional land use provisions stated in Sections (C), (D), & (E) of this ordinance and as stipulated by the *Permissible Use Charts* contained in Article 04, *Permissible Uses*, of the Unified Development Code (UDC); however, the following land uses shall be <u>prohibited</u> in all *Areas* of this Planned Development District:
 - Animal Boarding/Kennel without Outside Pens
 - Animal Clinic for Small Animals without Outdoor Pens
 - Animal Hospital or Clinic
 - Community Garden
 - Urban Farm
 - Caretakers Quarters/Domestic or Security Unit
 - Covenant, Monastery, or Temple
 - Limited Service Hotel
 - Full Service Hotel
 - Residence Hotel
 - Motel
 - Assisted Living Facility
 - Blood Plasma Donor Center
 - Cemetery/Mausoleum
 - Church/House of Worship
 - College, University, or Seminary
 - Convalescent Care Facility/Nursing Home
 - Congregate Care Facility/Elderly Housing
 - Daycare with Seven (7) or More Children
 - Emergency Ground Ambulance Services
 - Hospice
 - Hospital
 - Local Post Office

Development Standards

- Regional Post Office
- Temporary Carnival, Circus, or Amusement Ridge
- Private Country Club
- Private Club, Lodge or Fraternal Organization
- Theater
- Alcoholic Beverage Package Sales
- Alcoholic Beverage Store
- Antique/Collectible Store
- Brew Pub
- Business School
- Catering Service
- Temporary Christmas Tree Sales Lot and/or Similar Uses
- Copy Center
- Craft/Micro Brewery, Distillery and/or Winery
- Incidental Display
- Garden Supply/Plant Nursery
- Hair Salon and/or Manicurist
- Laundromat with Dropoff/Pickup Services
- Self-Service Laundromat
- Massage Therapist
- Private Museum or Art Gallery
- Night-Club, Discotheque, or Dance Hall
- Pawn Shop
- Permeant Cosmetics
- Pet Shop
- Temporary Real Estate Sales Office
- Rental Store without Outside Storage and/or Display
- Restaurant with less than 2,000 SF with Drive-Through or Drive-In
- Restaurant with less than 2,000 SF without Drive-Through or Drive-In
- Restaurant with 2,000 SF or more with Drive-Through or Drive-In
- Restaurant with 2,000 SF or more without Drive-Through or Drive-In
- Retail Store with Gasoline Sales that has Two (2) or Less Dispensers (i.e. a Maximum of Four [4] Vehicles]
- Retail Store with Gasoline Sales that has more than Two (2) Dispensers
- Secondhand Dealer
- Art, Photography, or Music Studio
- Tailor, Clothing, and/or Apparel Shop
- Tattoo and/or Body Piercing
- Taxidermist Shop
- Bail Bond Service
- Commercial Cleaners
- Custom and Craft Work
- Electrical, Watch, Clock, jewelry and/or Similar Repair
- Fee Store or Ranch Supply
- Furniture Upholstery/Refinishing and Resale
- Gunsmith Repair and Sales
- Rental, Sales and Service of Heavy Machinery and Equipment
- Locksmith
- Medical or Scientific Research Lab
- Manufactured Home Sales
- Shoe and Boot Repair and Sales
- Trade School
- Major Automotive Repair Garage
- Minor Automotive Repair Garage
- Automobile Rental
- New or Used Boat and Trailer Dealership

Development Standards

- Full Service Car Wash
- Self-Service Car Wash
- New and/or Used Indoor Motor Vehicle Dealership/Showroom
- New Motor Vehicle Dealership for Cars and Light Trucks
- Commercial Parking Lot
- Recreational Vehicle (RV) Sales and Service
- Service Station
- Towing and Impound Yard
- Towing Service without Storage
- Truck Rental
- Truck Stop with Gasoline Sales and Accessory Services
- Carpet and Rug Cleaning
- Environmentally Hazardous Materials
- Food Processing with No Animal Slaughtering
- Light Assembly and Fabrication
- Heavy Manufacturing
- Light Manufacturing
- Mining and Extraction of Sand, Gravel, Oil and/or Other Materials
- Printing and Publishing
- Salvage or Reclamation of Products Indoors
- Sheet Metal Shop
- Welding Repair
- Cold Storage Plant
- Mini-Warehouse
- Wholesale Showroom Facility
- Bus Charter Service and Service Facility
- Radio Broadcasting
- Recording Studio
- Trucking Company
- (4) <u>Landscape Standards</u>. Unless specifically provided for by this Planned Development District ordinance, and in addition to the requirements of Article 08, <u>Landscape and Fence Standards</u>, of the Unified Development Code (UDC), <u>Areas 1, 2, & 3 -- as depicted in Exhibit 'C' of this ordinance -- shall be subject to the following requirements:</u>
 - (a) <u>Landscape Buffer (SH-205)</u>. A minimum of a 25-foot landscape buffer shall be provided along the frontage of SH-205 (*outside of and beyond any required right-of-way dedication*), and shall incorporate ground cover, a *built-up* berm, and shrubbery along the entire length of the frontage. Berms and shrubbery shall have a minimum combined height of 48-inches. In addition, three (3) canopy trees and four (4) accent trees shall be planted per 100-linear feet of frontage. A meandering five (5) foot sidewalk shall be constructed within the 25-foot landscape buffer.
 - (b) <u>Landscape Buffer (Mims Road and Sids Road)</u>. A minimum of a ten (10) foot landscape buffer shall be provided along the frontage of Mims Road and Sids Road (outside of and beyond any required right-of-way dedication). In addition, one (1) canopy and one (1) accent trees shall be required to be planted per 50-linear feet of frontage. A five (5) foot sidewalk shall be constructed within the ten (10) foot landscape buffer.
- (5) <u>Building and Design Standards</u>. All buildings proposed within *Areas 1, 2, & 3 -- as depicted in Exhibit 'C' of this ordinance --* shall incorporate complementary architectural styles, building materials, and colors. The Architecture Review Board (ARB) shall review all building elevations during the site plan process to ensure that a complementary design

Z2024-028: PD-44 Ordinance No. 24-30; PD-44

Development Standards

scheme and building materials are being proposed, and that the design is consistent and complimentary to the existing buildings on the site. In addition, buildings that are adjacent to or that will be highly visibility from S. Goliad Street (*SH-205*) should generally conform to the *General Overlay District Standards*; however, buildings internal to the site should be given special consideration through the variance process to allow more functional buildings and building materials.

(6) <u>Variances</u>. The variance procedures and standards for approval that are set forth in the Unified Development Code (UDC) shall apply to any application for variances to this ordinance; however, in considering a variance to the standards of this ordinance the Architectural Review Board (ARB) and Planning and Zoning Commission shall consider the previous approvals and design schemes of the overall campus and look to create uniformity in design and aesthetics for the area.

(C) <u>AREA 1</u>.

- (1) <u>Permitted Uses</u>. Area 1 -- as depicted in Exhibit 'C' of this ordinance -- shall be subject to the land uses permitted within the Heavy Commercial (HC) District, as stipulated by the Permissible Use Charts contained within Article 04, Permissible Uses, of the Unified Development Code (UDC); however, the following additional land use provisions shall apply to Area 1:
 - (a) The following additional land uses shall be permitted by-right:
 - Private Indoor Gun Range

<u>NOTE</u>: For the purposes of this Planned Development District ordinance, a <u>Private Indoor Gun Range</u> shall be defined as a gun range that is fully contained within an enclosed area (*i.e. all activities shall be done inside an indoor building*) that is intended for the private use of employees of Rayburn Electric Cooperative and their guests.

- (b) The following additional land uses shall be permitted as an accessory land use to an *Corporate Office Campus/Warehouse* land use:
 - Major Automotive Repair Garage
 - Service of Heavy Machinery and Equipment
 - Self-Service Car Wash
 - Welding Repair
- (2) <u>Development Standards</u>. Unless specifically provided for by this Planned Development District ordinance, the development standards for *Area 1* shall be those stipulated for properties in the Heavy Commercial (HC) District as stipulated by Article 05, *District Development Standards*, of the Unified Development Code (UDC).

(D) AREA 2.

- (1) <u>Permitted Uses</u>. Area 2 -- as depicted in Exhibit 'C' of this ordinance -- shall be subject to the land uses permitted within the Commercial (C) District, as stipulated by the <u>Permissible Use Charts</u> contained within Article 04, <u>Permissible Uses</u>, of the Unified Development Code (UDC); however, the following additional land use provisions shall apply to <u>Area 2</u>:
 - (a) The following additional land uses shall be permitted by-right:

Development Standards

- Private Outdoor Recreation Facilities
- Banquet Facility/Event Hall

<u>NOTE</u>: For the purposes of this Planned Development District ordinance, the <u>Private Outdoor Recreation Facilities</u> land use shall be defined as private recreation facilities (e.g. pickleball courts, basketball courts, picnic areas, playgrounds, or similar uses) that are intended for the private use of employees of Rayburn Electric Cooperative and their guests.

(2) <u>Development Standards</u>. Unless specifically provided for by this Planned Development District ordinance, the development standards for *Area 2* shall be those stipulated for properties in the Commercial (C) District as stipulated by Article 05, *District Development Standards*, of the Unified Development Code (UDC).

(E) <u>AREA 3</u>.

- (1) <u>Permitted Uses</u>. Area 3 -- as depicted in Exhibit 'C' of this ordinance -- shall be subject to the land uses permitted within the Commercial (C) District, as stipulated by the <u>Permissible Use Charts</u> contained within Article 04, <u>Permissible Uses</u>, of the Unified Development Code (UDC); however, the following additional land use provisions shall apply to <u>Area 3</u>:
 - (a) The following additional land uses shall be permitted by-right:
 - Outdoor Commercial Amusement/Recreation
 - Banquet Facility/Event Hall
 - Solar Collector Energy Panels (Ground Mounted)¹

NOTES:

- 1: The <u>Solar Collector Energy Panels</u> land use shall adhere to the following *Conditional Land Use Standards*:
 - (1) The <u>Solar Collector Energy Panels</u> shall be required to be shown on a site plan that is approved by the Planning and Zoning Commission.
 - (2) The <u>Solar Collector Energy Panels</u> shall be fully screened from the public's view (*i.e.* adjacent properties or rights-of-way) by a solid masonry screening wall. As an alternative, the Planning and Zoning Commission may grant the use of three (3) tiered screening and berms where it is deemed to be an appropriate screening alternative.
 - (3) All ground mounted or pole mounted <u>Solar Collector Energy Panels</u> shall be located outside of any building setbacks or easements.
 - (4) The maximum overall height of ground mounted or pole mounted <u>Solar Collector Energy</u> <u>Panels</u> shall be eight (8) feet.
 - (5) <u>Solar Collector Energy Panels</u> shall meet all other pertinent requirements of the Unified Development Code (UDC).
- (2) <u>Development Standards</u>. Unless specifically provided for by this Planned Development District ordinance, the development standards for *Area 3* shall be those stipulated for properties in the Commercial (C) District as stipulated by Article 05, *District Development Standards*, of the Unified Development Code (UDC).

Page 11

Page 28 of 112

CITY OF ROCKWALL

ORDINANCE NO. 24-32

SPECIFIC USE PERMIT NO. S-340

AN ORDINANCE OF THE CITY COUNCIL OF THE CITY OF ROCKWALL, TEXAS, AMENDING PLANNED DEVELOPMENT DISTRICT 8 (PD-8) [ORDINANCE NO. 23-40] AND THE UNIFIED DEVELOPMENT CODE (UDC) [ORDINANCE NO. 20-02] OF THE CITY OF ROCKWALL, ROCKWALL COUNTY, TEXAS, AS PREVIOUSLY AMENDED, SO AS TO GRANT A SPECIFIC USE PERMIT (SUP) FOR RESIDENTIAL INFILL ADJACENT TO AN SUBDIVISION **ESTABLISHED** TO ALLOW CONSTRUCTION OF A SINGLE-FAMILY HOME ON A 0.2273-ACRE PARCEL OF LAND, IDENTIFIED AS LOT 5, BLOCK B, OF THE HARBOR LANDING, PHASE 2 ADDITION, CITY OF ROCKWALL, ROCKWALL COUNTY, TEXAS; AND MORE SPECIFICALLY DESCRIBED AND DEPICTED IN EXHIBIT 'A' OF THIS ORDINANCE; PROVIDING FOR SPECIAL CONDITIONS; PROVIDING FOR A PENALTY OF FINE NOT TO EXCEED THE SUM OF TWO THOUSAND DOLLARS (\$2,000.00) FOR EACH OFFENSE: PROVIDING FOR A SEVERABILITY CLAUSE: PROVIDING FOR A REPEALER CLAUSE; PROVIDING FOR AN EFFECTIVE DATE.

WHEREAS, the City has received a request by David Bohorquez for the approval of a <u>Specific Use Permit (SUP)</u> for Residential Infill Adjacent to an Established Subdivision for the purpose of constructing a single-family home on a 0.2273-acre parcel of land identified as Lot 5, Block B, of the Harbor Landing, Phase 2 Addition, City of Rockwall, Rockwall County, Texas, zoned Planned Development District 8 (PD-8) [Ordinance No. 23-40] for Single-Family 10 (SF-10) District land uses, addressed as 329 Harborview Drive, and being more specifically described and depicted in Exhibit 'A' of this ordinance, which herein after shall be referred to as the Subject Property and incorporated by reference herein; and

WHEREAS, the Planning and Zoning Commission of the City of Rockwall and the governing body of the City of Rockwall, in compliance with the laws of the State of Texas and the ordinances of the City of Rockwall, have given the requisite notices by publication and otherwise, and have held public hearings and afforded a full and fair hearing to all property owners generally, and to all persons interested in and situated in the affected area and in the vicinity thereof, the governing body in the exercise of its legislative discretion has concluded that Planned Development District 8 (PD-8) [Ordinance No. 23-40] and the Unified Development Code (UDC) [Ordinance No. 20-02] of the City of Rockwall should be amended as follows:

NOW, THEREFORE, BE IT ORDAINED by the City Council of the City of Rockwall, Texas;

SECTION 1. That Planned Development District 8 (PD-8) [Ordinance No. 23-40] and the Unified Development Code (UDC) [Ordinance No. 20-02] of the City of Rockwall, as heretofore amended, be and the same is hereby amended so as to grant a Specific Use Permit (SUP) for Residential Infill in an Established Subdivision to allow for the construction of a single-family home in an established subdivision in accordance with Article 04, Permissible Uses, of the Unified Development Code (UDC) [Ordinance No. 20-02] on the Subject Property; and,

Z2024-030: SUP for 329 Harborview Drive Ordinance No. 24-32; SUP # S-340

Page | 1

City of Rockwall, Texas

SECTION 2. That the Specific Use Permit (SUP) shall be subject to the requirements set forth in Planned Development District 8 (PD-8) [Ordinance No. 23-40] and Subsection 03.01, General Residential District Standards, of Article 05, District Development Standards, of the Unified Development Code (UDC) [Ordinance No. 20-02] -- as heretofore amended and may be amended in the future -- and with the following conditions:

2.1 OPERATIONAL CONDITIONS

The following conditions pertain to the construction of a single-family home on the *Subject Property* and conformance to these operational conditions are required:

- 1) The development of the *Subject Property* shall generally conform to the *Residential Plot Plan* as depicted in *Exhibit 'B'* of this ordinance.
- 2) The construction of a single-family home on the *Subject Property* shall generally conform to the *Building Elevations* depicted in *Exhibit 'C'* of this ordinance.
- 3) Once construction of the single-family home has been completed, inspected, and accepted by the City of Rockwall, this Specific Use Permit (SUP) shall expire, and no further action by the property owner shall be required.

2.2 COMPLIANCE

Approval of this ordinance in accordance with Subsection 02.02, *Specific Use Permits (SUP)* of Article 11, *Development Applications and Review Procedures*, of the Unified Development Code (UDC) will require the *Subject Property* to comply with the following:

- 1) Upon obtaining a *Building Permit*, should the contractor operating under the guidelines of this ordinance fail to meet the minimum operational requirements set forth herein and outlined in the Unified Development Code (UDC), the City may (*after proper notice*) initiate proceedings to revoke the Specific Use Permit (SUP) in accordance with Subsection 02.02(F), *Revocation*, of Article 11, *Development Applications and Revision Procedures*, of the Unified Development Code (UDC) [*Ordinance No. 20-02*].
- **SECTION 3.** That the official zoning map of the City be corrected to reflect the changes in zoning described herein.
- **SECTION 4.** That all ordinances of the City of Rockwall in conflict with the provisions of this ordinance be, and the same are hereby repealed to the extent of that conflict.
- **SECTION 5.** Any person, firm, or corporation violating any of the provisions of this ordinance shall be deemed guilty of a misdemeanor and upon conviction shall be punished by a penalty of fine not to exceed the sum of *TWO THOUSAND DOLLARS* (\$2,000.00) for each offence and each and every day such offense shall continue shall be deemed to constitute a separate offense.
- **SECTION 6.** If any section or provision of this ordinance or the application of that section or provision to any person, firm, corporation, situation or circumstance is for any reason judged invalid, the adjudication shall not affect any other section or provision of this ordinance or the application of any other section or provision to any other person, firm, corporation, situation or circumstance, and the City Council declares that it would have adopted the valid portions and applications of the ordinance without the invalid parts and to this end the provisions of this ordinance shall remain in full

Z2024-030: SUP for 329 Harborview Drive Ordinance No. 24-32; SUP # S-340

force and effect.

SECTION 7. That this ordinance shall take effect immediately from and after its passage.

PASSED AND APPROVED BY THE CITY COUNCIL OF THE CITY OF ROCKWALL, TEXAS, THIS THE 5^{th} DAY OF <u>AUGUST</u>, <u>2024</u>.

	Trace Johannesen, Mayor
ATTEST:	
Kristy Teague, City Secretary	
APPROVED AS TO FORM:	
AFFROVED AS TO FORM.	
Frank J. Garza, City Attorney	
1 st Reading: <u>July 15, 2024</u>	

2nd Reading: August 5, 2024

Exhibit 'A': Location Map

Address: 329 Harborview Drive

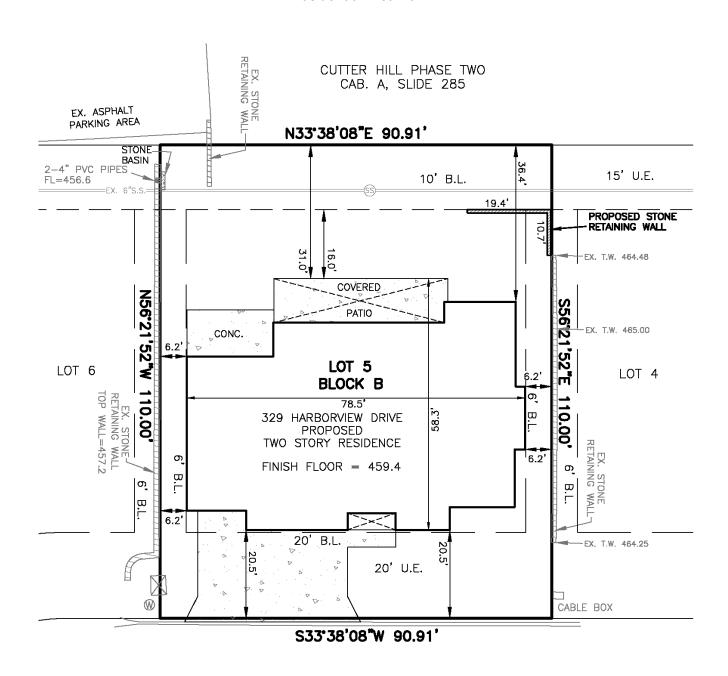
<u>Legal Description</u>: Lot 5, Block B, Harbor Landing Phase 2 Addition



Z2024-030: SUP for 329 Harborview Drive Ordinance No. 24-32; SUP # S-340

Page | 4

Exhibit 'B':
Residential Plot Plan




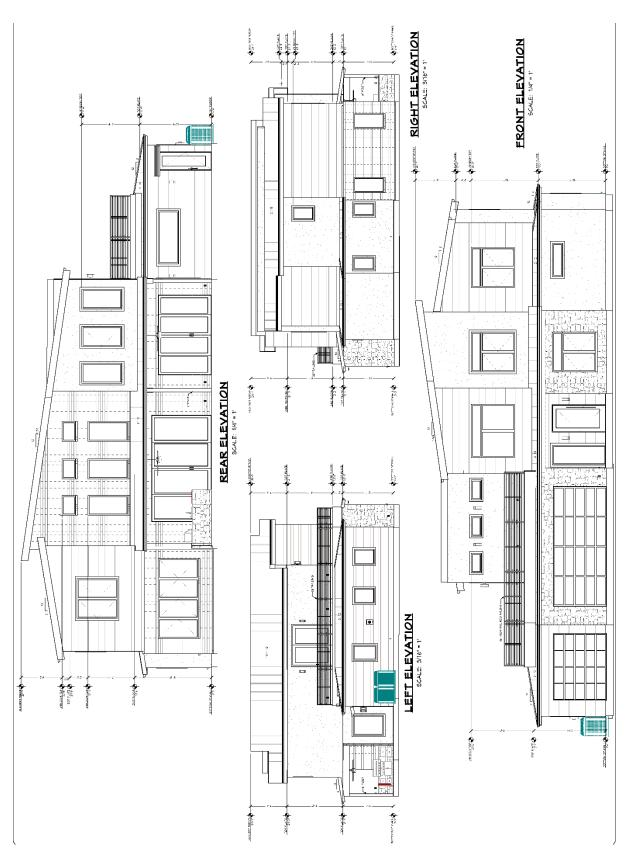


Exhibit 'C':
Building Elevations



Z2024-030: SUP for 329 Harborview Drive Ordinance No. 24-32; SUP # S-340

Page | 6

CITY OF ROCKWALL

ORDINANCE NO. 24-31

SPECIFIC USE PERMIT NO. S-339

AN ORDINANCE OF THE CITY COUNCIL OF THE CITY OF ROCKWALL, TEXAS. **AMENDING** THE UNIFIED DEVELOPMENT CODE (UDC) [ORDINANCE NO. 20-02] OF THE CITY OF ROCKWALL, ROCKWALL COUNTY, TEXAS, AS PREVIOUSLY AMENDED, SO AS TO GRANT A SPECIFIC USE PERMIT (SUP) FOR A DETACHED GARAGE THAT EXCEEDS THE MAXIMUM SIZE AND HEIGHT ON A 0.3168-ACRE PARCEL OF LAND, IDENTIFIED AS LOT 3, BLOCK 5, GARNER ADDITION, CITY OF ROCKWALL, ROCKWALL COUNTY, TEXAS; AND MORE SPECIFICALLY DESCRIBED AND DEPICTED IN EXHIBIT 'A' OF THIS ORDINANCE: PROVIDING FOR SPECIAL CONDITIONS: PROVIDING FOR A PENALTY OF FINE NOT TO EXCEED THE SUM OF TWO THOUSAND DOLLARS (\$2,000.00) FOR EACH OFFENSE: PROVIDING FOR A SEVERABILITY CLAUSE; PROVIDING FOR A REPEALER CLAUSE; PROVIDING FOR AN EFFECTIVE DATE.

WHEREAS, the City has received a request by Ben Lewis for the approval of a <u>Specific Use Permit (SUP)</u> for a <u>Detached Garage</u> on a 0.3168-acre parcel of land identified as Lot 3, Block 5, Garner Addition, City of Rockwall, Rockwall County, Texas, zoned Single-Family 10 (SF-10) District, situated within the North SH-205 Overlay (N. SH-205 OV) District, addressed as 911 N. Alamo Road, and being more specifically described and depicted in <u>Exhibit</u> 'A' of this ordinance, which herein after shall be referred to as the <u>Subject Property</u> and incorporated by reference herein; and

WHEREAS, the Planning and Zoning Commission of the City of Rockwall and the governing body of the City of Rockwall, in compliance with the laws of the State of Texas and the ordinances of the City of Rockwall, have given the requisite notices by publication and otherwise, and have held public hearings and afforded a full and fair hearing to all property owners generally, and to all persons interested in and situated in the affected area and in the vicinity thereof, the governing body in the exercise of its legislative discretion has concluded that the Unified Development Code (UDC) [Ordinance No. 20-02] of the City of Rockwall should be amended as follows:

NOW, THEREFORE, BE IT ORDAINED by the City Council of the City of Rockwall, Texas;

SECTION 1. That the Unified Development Code (UDC) [*Ordinance No. 20-02*] of the City of Rockwall, as heretofore amended, be and the same is hereby amended so as to grant a Specific Use Permit (SUP) for a *Detached Garage* that exceeds the maximum permissible size and height as stipulated by Article 05, *District Development Standards*, of the Unified Development Code (UDC) [*Ordinance No. 20-02*] on the *Subject Property*; and,

SECTION 2. That the Specific Use Permit (SUP) shall be subject to the requirements set forth in Subsection 03.01, *General Residential District Standards* and Subsection 03.07, *Single-Family 10 (SF-10) District*, of Article 05, *District Development Standards*, of the Unified Development Code (UDC) [Ordinance No. 20-02] -- as heretofore amended and may be amended in the future

Z2024-029: SUP for 911 N. Alamo Road Ordinance No. 24-31; SUP # S-339 Page | 1

City of Rockwall, Texas

-- and with the following conditions:

2.1 OPERATIONAL CONDITIONS

The following conditions pertain to the construction of a *Detached Garage* on the *Subject Property* and conformance to these operational conditions are required:

- 1) The development of the *Subject Property* shall generally conform to the *Residential Plot Plan* as depicted in *Exhibit 'B'* of this ordinance.
- 2) The construction of a *Detached Garage* on the *Subject Property* shall generally conform to the *Building Elevations* depicted in *Exhibit 'C'* of this ordinance.
- 3) The *Detached Garage* shall not exceed a maximum height of 20-feet.
- 4) The Detached Garage shall not exceed a maximum size of 910 SF.

2.2 COMPLIANCE

Approval of this ordinance in accordance with Subsection 02.02, *Specific Use Permits (SUP)* of Article 11, *Development Applications and Review Procedures*, of the Unified Development Code (UDC) will require the *Subject Property* to comply with the following:

- 1) Upon obtaining a Building Permit, should the contractor operating under the guidelines of this ordinance fail to meet the minimum operational requirements set forth herein and outlined in the Unified Development Code (UDC), the City may (after proper notice) initiate proceedings to revoke the Specific Use Permit (SUP) in accordance with Subsection 02.02(F), Revocation, of Article 11, Development Applications and Revision Procedures, of the Unified Development Code (UDC) [Ordinance No. 20-02].
- **SECTION 3.** That the official zoning map of the City be corrected to reflect the changes in zoning described herein.
- **SECTION 4.** That all ordinances of the City of Rockwall in conflict with the provisions of this ordinance be, and the same are hereby repealed to the extent of that conflict.
- **SECTION 5.** Any person, firm, or corporation violating any of the provisions of this ordinance shall be deemed guilty of a misdemeanor and upon conviction shall be punished by a penalty of fine not to exceed the sum of *TWO THOUSAND DOLLARS* (\$2,000.00) for each offence and each and every day such offense shall continue shall be deemed to constitute a separate offense.
- **SECTION 6.** If any section or provision of this ordinance or the application of that section or provision to any person, firm, corporation, situation or circumstance is for any reason judged invalid, the adjudication shall not affect any other section or provision of this ordinance or the application of any other section or provision to any other person, firm, corporation, situation or circumstance, and the City Council declares that it would have adopted the valid portions and applications of the ordinance without the invalid parts and to this end the provisions of this ordinance shall remain in full force and effect.
- **SECTION 7.** That this ordinance shall take effect immediately from and after its passage.

PASSED AND APPROVED BY THE CITY COUNCIL OF THE CITY OF ROCKWALL, TEXAS, THIS THE 5^{th} DAY OF <u>AUGUST</u>, <u>2024</u>.

	Trace Johannesen, Mayor	
ATTEST:		
Kristy Teague, City Secretary		
APPROVED AS TO FORM:		
Frank J. Garza, City Attorney		
1 st Reading: <u>July 15, 2024</u>		

2nd Reading: August 5, 2024

Exhibit 'A': Location Map

Address: 911 N. Alamo Road

Legal Description: Lot 3, Block 5, Garner Addition

Z2024-029: SUP for 911 N. Alamo Road_Z2024-029: SUP for 911 N. Alamo Road_





City of Rockwall
Planning & Zoning Department
385 S. Goliad Street
Rockwall, Exas 75087
(P): (972) 771-7745
(W): www.rockwall.com

The City of Rockwall GIS maps are continually under development and therefore subject to change without notice. While we endeavor to provide timely and accurate information, we make no guarantees. The City of Rockwall makes no warranty, express or implied, including warranties of merchantability and fitness for a particular purpose. Use of the information is the sole responsibility of the user.



Z2024-026: SUP for 711 Lamar Ordinance No. 24-31; SUP # S-339 Page | 4

City of Rockwall, Texas

Exhibit 'B':
Residential Plot Plan

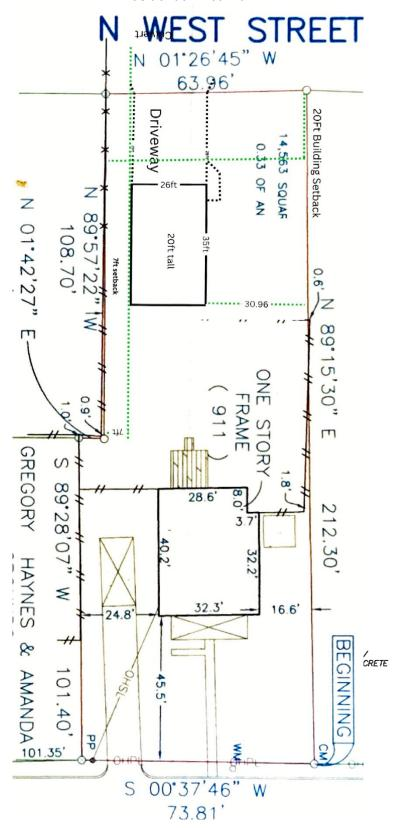

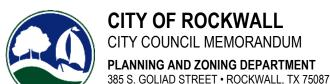


Exhibit 'C': Building Elevations





PHONE: (972) 771-7745 • EMAIL: PLANNING@ROCKWALL.COM

TO: Mayor and City Council
CC: Mary Smith, City Manager

Joey Boyd, Assistant City Manager

FROM: Ryan Miller, *Director of Planning and Zoning*

DATE: August 5, 2024

SUBJECT: MIS2024-016; Exception Request for 559 E. IH-30 (i.e. Rockwall Village Shopping Center)

On June 14, 2024, the applicant -- John Hagaman of Sabre Realty -- submitted an application requesting an exception to allow artificial or synthetic plant materials (i.e. artificial turf/grass), that had been installed without a building permit, to remain on the subject property at 559 E. IH-30. The subject property -- also known as Carlisle Plaza -- is a 10.104-acre parcel of land (i.e. Lot 3 of the Carlisle Plaza Addition) that is zoned Commercial (C) District, and is situated in between Ridge Road and IH-30. With the submittal of this application, the applicant also included a letter stating that the artificial turf has helped in controlling the amount of dust coming into the businesses within the shopping center, and that it may be beneficial in controlling allergens and airborne bacteria normally associated with natural plantings. The applicant also indicated that it was a more visually appealing alternative to grass and/or the other substrates that were previously been installed in the landscape islands, and provided images of the four (4) parking lot islands [see Figure 1].

FIGURE 1: PHOTOS PROVIDED BY THE APPLICANT OF THE AREAS WITH ARTIFICIAL TURF









Through aerial imagery staff has verified that the artificial turf has been in place since at least January 2023. Staff should note that prior to June 2024 artificial or synthetic plant materials were prohibited on all residential and non-residential properties in the City of Rockwall; however, on June 3, 2024 the City Council adopted *Ordinance No. 24-21*, which allowed artificial or synthetic plant materials on residential properties under certain circumstances and granted the Planning and Zoning Commission the ability to grant exceptions for non-residential properties subject to certain criteria. Specifically for non-residential properties, Section 04, *Landscape Materials*, of Article 08, *Landscape and Fence Standards*, of the Unified Development Code (UDC) was changed to state that "(a)rtificial or synthetic plant materials (e.g. artificial grass, turf, trees shrubs) shall be prohibited on all non-residentially zoned property; however, the Planning and Zoning Commission can grant an *Exception* in accordance with the procedures contained in Article 09.01, *Exceptions to the General Standards*, of Article 11, *Development Applications and Review Procedures*, of the Unified Development Code (UDC) where it is found that the artificial plant materials are integral to the operations of the proposed non-residential land use or where it will serve as an on-site amenity to the non-residential land use."

Based on this section of the Unified Development Code (UDC), staff brought the applicant's exception request forward to the Planning and Zoning Commission on June 25, 2024, and the Planning and Zoning Commission approved a motion to deny

the request without prejudice by a vote of 6-0 (*with one* [1] open seat). Since this case was denied without prejudice, the applicant was able to resubmit the original application without having to wait the one (1) year reapplication period, and on July 19, 2024 the applicant resubmitted the same application. The only new information provided by the applicant was a specification sheet/test report indicating that the installed product did <u>not</u> contain PFAS (*i.e. Perflorinated Alkylated Substances*). This new application was presented to the Planning and Zoning Commission on July 30, 2024, and the Planning and Zoning Commission failed to pass a motion to approve the case by a vote of 3-2 (*with Commissioners Womble and Conway dissenting, Commissioner Hustings absent, and one* [1] open seat). No other motions were made after the failed motion, and -- *in accordance with the procedures of the Unified Development Code (UDC)* -- the case was deemed to be denied with prejudice. Staff should note that according to the procedures of Article 09.01, *Exceptions to the General Standards*, of Article 11, *Development Applications and Review Procedures*, of the Unified Development Code (UDC) all exceptions require the approval of a supermajority vote (*i.e. a three-fourths vote of those members present*), with a minimum of four (4) votes in the affirmative required for approval.

In response to this action and in accordance with the procedures of Article 09.01, *Exceptions to the General Standards*, of Article 11, *Development Applications and Review Procedures*, of the Unified Development Code (UDC), the applicant submitted an appeal to the Director of Planning and Zoning on July 31, 2024 requesting that the case to be heard by the City Council. According to the referenced section of the Unified Development Code (UDC), "(i)f the Planning and Zoning Commission denies a request for an exception, the applicant may appeal the decision to the City Council by filling a written appeal to the Director of Planning and Zoning or his/her designee. Approval of any exception to the requirements of this section by the Planning and Zoning Commission or City Council shall require a supermajority vote (*i.e. a three-fourths vote of those members present*), with a minimum of four (4) votes in the affirmative required for approval." In reviewing a request for an appeal, the City Council should consider the same criteria for granting an exception as the Planning and Zoning Commission [Section 09.03; UDC]. This criterion is as follows:

- (a) If the proposed compensatory measures sufficiently offset the requested variance or exception.
- (b) If such a request will substantially or permanently injure the appropriate use of adjacent property.
- (c) If such a request will adversely affect the health, safety, and/or general welfare of the public.
- (d) If such a request will be contrary to the public interest.
- (e) If such a request will authorize the operation of a use other than those uses specifically authorized for the district in which the subject property is located.
- (f) If such a request will be in harmony with the spirit and intent of the Unified Development Code (UDC), Comprehensive Plan, and/or other City policies.
- (g) If such a request will alter the essential character of the district in which the subject property is located.
- (h) If such a request will substantially weaken the general purpose of the zoning requirements established for the district in which the subject property is located.

In the attached packet, staff has included the previous packets from the June 25, 2024 and July 30, 2024 Planning and Zoning Commission meetings, which include all the documents and pictures submitted by the applicant for the requests along with staff's memorandums. Staff has also attached a copy of the applicant's request to appeal the case to the City Council. Should the City Council have any questions concerning this case, staff and the applicant will be available at the <u>August 5</u>, 2024 City Council meeting.

 From:
 John Hagaman

 To:
 Miller, Ryan

 Cc:
 Carla Visnick

Subject: Rockwall Village Artificial Turf

Date: Wednesday, July 31, 2024 1:27:53 PM

Attachments: Outlook-nv2thf3p.pnq

Ryan,

I would like to formally appeal last night's decision to the City Council.

This artificial turf installation has been in the Rockwall Village shopping center since Fall of 2020. Although this was placed there before a variance was requested, I wish for it to remain in place. We have struggled for years to maintain adequate plant material in these islands based on irrigation and the amount of high traffic that this area receives. This center was built long before the current standards for percentage of landscaping for the amount of concrete parking area that is in this center. We never want to waste any of the small amount of green space that this center does have, with adding more hardscape materials. Grass that wouldn't grow and the mud that was created made these islands difficult for our maintenace teams.

The manufacturing process and quality of artificial turf over the years has drastically improved. The life span and maintenance requirements are much less today than they were just 5 years ago. Areas with turf installation require no irrigation. This is widely beneficial to our teams since there are no possible breaks, and beneficial to the Rockwall area in that water consumption is reduced. More commercial applications will be made in the future as this product continues to evolve. I urge the city to use this installation as a case study to evaluate how other areas could benefit from its use. From city and RISD properties, artificial turf has many advantages that more and more people are becoming aware of.

Since the installation of this turf, our tenants in this area of the center have noticed the reduced amount of dirt and debris that is tracked into their locations. We strive to create the best property for our tenants and thus this center has never been below 85% capacity. Additions like the turf continues to give the best landscaping appeal that we can to our tenants and their customers, given the external factors mentioned above.

	r 11		1	• • • • • • • • • • • • • • • • • • • •		•		
11	tormali	Iv request t	nat the	city counci	i grant t	he variance [.]	for this	s project.

Sincerely,

John Hagaman



john@gostaroutdoor.com - 877-467-8002 - gostaroutdoor.com

CAUTION: This email originated from outside of the organization. Do not click links or open attachments unless you recognize the sender and know the content is safe.

CAUTION: This email originated from outside of the organization. Do not click links or open attachments unless you recognize the sender and know the content is safe.



CITY OF ROCKWALL

PLANNING AND ZONING COMMISSION MEMORANDUM

PLANNING AND ZONING DEPARTMENT

385 S. GOLIAD STREET • ROCKWALL, TX 75087

PHONE: (972) 771-7745 • EMAIL: PLANNING@ROCKWALL.COM

TO: Planning and Zoning Commission

FROM: Angelica Guevara, Planning Technician

DATE: July 30, 2024

SUBJECT: MIS2024-016; Exception Request for 559 E. IH-30 (i.e. Rockwall Village Shopping Center)

On June 25, 2024, the Planning and Zoning Commission denied a request by the applicant -- John Hagaman of Sabre Realty -- for an exception to allow the installation of artificial or synthetic plant materials (*i.e. artificial turf/grass*). In making the motion the Planning and Zoning Commission stipulated that the denial was without prejudice, and the motion passed by a vote of 6-0. Since the Planning and Zoning Commission indicated that the denial was without prejudice, the applicant was able to resubmit a new application at the following application deadline. Based on this, the applicant resubmitted a development application on July 19, 2024, requesting the approval of an exception to the landscape material requirements to allow the installation of artificial or synthetic plant materials (*i.e. artificial turf/grass*). The subject property is located on a 10.104-acre parcel of land (*i.e. Lot 3 of the Carlisle Plaza Addition*), is zoned Commercial (C) District, is situated within the IH-30 Overlay (IH-30 OV) District and the Scenic Overlay (SOV) District, and is addressed as 559 E. IH-30. As part of the new application, the applicant submitted a letter stating that the artificial turf is currently installed on the parking lot islands and is making the request to allow it to remain in place [see Figure 1].





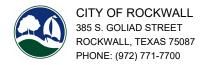




FIGURE 1: PHOTOS PROVIDED BY THE APPLICANT OF THE AREAS WITH ARTIFICIAL TURF

According to Section 04, Landscape Materials, of Article 08, Landscape and Fence Standards, of the Unified Development Code (UDC), "(a)rtificial or synthetic plant materials (e.g. artificial grass, turf, trees shrubs) shall be prohibited on all non-residentially zoned property however, the Planning and Zoning Commission can grant an Exception in accordance with the procedures contained in Article 09.01, Exceptions to the General Standards, of Article 11, Development Applications and Review Procedures, of the Unified Development Code (UDC) where it is found that the artificial plant materials are integral to the operations of the proposed non-residential land use or where it will serve as an on-site amenity to the non-residential land use." As was stated in the letter, the applicant feels the artificial turf helps to control the amount of dust coming into the businesses and may be beneficial in controlling allergens and airborne bacteria normally associated with natural plantings. The applicant has also indicated that this creates a positive visual appeal to consumers visiting the local stores. In addition, the applicant stated that by approving this exception, the Planning and Zoning Commission may use this as a case study for additional requests within the City of Rockwall. In regard to this, the applicant provided a specification sheet for the existing artificial turf that shows that the product does not contain PFAS (i.e. Perfluorinated Alkylated Substances). With this being said, the approval of an exception to the landscape material requirements is a discretionary decision for the Planning and Zoning Commission. Should the Planning and Zoning Commission have any questions concerning the applicant's request, staff will be available at the meeting on July 30, 2024.

PROJECT COMMENTS



DATE: 7/25/2024

PROJECT NUMBER: MIS2024-016

PROJECT NAME: Exception to Artificial Turf at 559 E. IH 30

SITE ADDRESS/LOCATIONS: 559 E. IH 30

CASE CAPTION: Discuss and consider a request by John Hagaman of Sabre Realty for the approval of a Miscellaneous Case for an Exception to

allow artificial or synthetic plant materials on a 10.104-acre parcel of land identified as Lot 3 of the Carlisle Plaza Addition, City of Rockwall, Rockwall County, Texas, zoned Commercial (C) District, situated within IH-30 Overlay (IH-30 OV) District and the Scenic

Overlay (SOV) District, addressed as 559 E. IH-30, and take any action necessary.

DEPARTMENT	REVIEWER	DATE OF REVIEW	STATUS OF PROJECT	
ENGINEERING	Madelyn Price	07/24/2024	Approved	
No Comments				
DEPARTMENT	REVIEWER	DATE OF REVIEW	STATUS OF PROJECT	
BUILDING	Craig Foshee	07/24/2024	Approved	
No Comments				
DEPARTMENT	REVIEWER	DATE OF REVIEW	STATUS OF PROJECT	
FIRE	Ariana Kistner	07/24/2024	N/A	
No Comments				
DEPARTMENT	REVIEWER	DATE OF REVIEW	STATUS OF PROJECT	
GIS	Lance Singleton	07/22/2024	N/A	
No Comments				
DEPARTMENT	REVIEWER	DATE OF REVIEW	STATUS OF PROJECT	
POLICE	Chris Cleveland	07/23/2024	Approved	
No Comments				
DEPARTMENT	REVIEWER	DATE OF REVIEW	STATUS OF PROJECT	
PARKS	Angelica Guevara	07/25/2024	Approved w/ Comments	
07/25/2024: Wrinkles in installa	ation can be a trip hazard and possible heat islar	nd being surrounded by concrete.		
DEPARTMENT	REVIEWER	DATE OF REVIEW	STATUS OF PROJECT	
PLANNING	Angelica Guevara	07/24/2024	Approved w/ Comments	

Please address the following comments (M= Mandatory Comments; I = Informational Comments)

- I.1 This is a request for the approval of a Miscellaneous Case for an Exception to allow artificial or synthetic plant materials on a 10.104-acre parcel of land identified as Lot 3 of the Carlisle Plaza Addition, City of Rockwall, Rockwall County, Texas, zoned Commercial (C) District, situated within IH-30 Overlay (IH-30 OV) District and the Scenic Overlay (SOV) District, addressed as 559 E. IH-30.
- 1.2 For questions or comments concerning this case please contact Angelica Guevara in the Planning Department at (972) 772-6438, or email aguevara@rockwall.com.
- I.3 According to Section 04, Approved Landscape Materials, of Article 08, Landscape and Fence Standards, of the Unified Development Code (UDC), "(a)rtificial or synthetic plant materials (e.g. artificial grass, turf, trees shrubs) shall be prohibited on all non-residentially zoned property." In this case, you are requesting approval of artificial turf landscaping, which requires review by the Planning and Zoning Commission. The code goes on to state that an Exception may be granted by the Planning and Zoning Commission if it is found that the artificial plant materials are integral to the operations of the proposed non-residential land use or where it will serve as an on-site amenity to the nonresidential land use. In this case, the artificial landscaping is currently installed and requires approval by the Planning and Zoning Commission to remain in place.
- I.4 Please note the scheduled meeting for this case:
- 1) Planning & Zoning meeting will be held on July 30, 2024 at 6:00 PM in the council chambers at City Hall.
- 1.5 Please note that a representative is required to be present for the meeting to answer any questions the Planning and Zoning Commission may have regarding your request.



DEVELOPMENT APPLICATION

City of Rockwall Planning and Zoning Department 385 S. Goliad Street Rockwall, Texas 75087

PLANNING & ZONING CASE NO.
<u>NOTE:</u> THE APPLICATION IS NOT CONSIDERED ACCEPTED BY THE CITY UNTIL THE PLANNING DIRECTOR AND CITY ENGINEER HAVE SIGNED BELOW.
DIRECTOR OF PLANNING:

CITY ENGINEER:

\sim		
PLEASE CHECK THE APPROPRIATE BOX BELO	W TO INDICATE THE TYPE OF D	EVELOPMENT REQUEST [SELECT ONLY ONE BOX]:
PLATTING APPLICATION FEES: ☐ MASTER PLAT (\$100.00 + \$15.00 ACRE) 1 ☐ PRELIMINARY PLAT (\$200.00 + \$15.00 ACRE) 1 ☐ FINAL PLAT (\$300.00 + \$20.00 ACRE) 1 ☐ REPLAT (\$300.00 + \$20.00 ACRE) 1 ☐ AMENDING OR MINOR PLAT (\$150.00) ☐ PLAT REINSTATEMENT REQUEST (\$100.00)		ZONING APPLICATION FEES: ☐ ZONING CHANGE (\$200.00 + \$15.00 ACRE) ¹ ☐ SPECIFIC USE PERMIT (\$200.00 + \$15.00 ACRE) ¹ & 2 ☐ PD DEVELOPMENT PLANS (\$200.00 + \$15.00 ACRE) ¹ OTHER APPLICATION FEES: ☐ TREE REMOVAL (\$75.00) ☐ VARIANCE REQUEST/SPECIAL EXCEPTIONS (\$100.00) ²
SITE PLAN APPLICATION FEES: SITE PLAN (\$250.00 + \$20.00 ACRE) 1		NOTES: 1: IN DETERMINING THE FEE, PLEASE USE THE EXACT ACREAGE WHEN MULTIPLYING BY THI PER ACRE AMOUNT. FOR REQUESTS ON LESS THAN ONE ACRE, ROUND UP TO ONE (1) ACRE.

☐ REPLAT (\$300.☐ AMENDING OR	300.00 + \$20.00 ACRE) 1 00 + \$20.00 ACRE) 1 R MINOR PLAT (\$150.00) TEMENT REQUEST (\$100.00)	☐ PD DEVELOPMENT PLANS (\$200.00 + \$15.00 ACRE) OTHER APPLICATION FEES: ☐ TREE REMOVAL (\$75.00) VARIANCE REQUEST/SPECIAL EXCEPTIONS (\$100.00) 2						
	CATION FEES: 50.00 + \$20.00 ACRE) ¹ E PLAN/ELEVATIONS/LANDSCAPING PLAN (\$100.00)	PER ACRE AMOUNT, FOR 2: A \$1,000.00 FEE WILL	MOTES: 1: IN DETERMINING THE FEE, PLEASE USE THE EXACT ACREAGE WHEN MULTIPLYING BY THE PER ACRE AMOUNT. FOR REQUESTS ON LESS THAN ONE ACRE, ROUND UP TO ONE (1) ACRE. 2: A \$1,000.00 FEE WILL BE ADDED TO THE APPLICATION FEE FOR ANY REQUEST THAT INVOLVES CONSTRUCTION WITHOUT OR NOT IN COMPLIANCE TO AN APPROVED BUILDING					
PROPERTY INFO	ORMATION [PLEASE PRINT]							
ADDRES	s 559 DAYN 1-30							
SUBDIVISIO	N Hard Control		LOT		BLOCK	Fig.		
GENERAL LOCATION	N RIPLIE @ 30 -ROC	Kwan Vin	Alle		1			
ZONING, SITE P	LAN AND PLATTING INFORMATION [PLEAS	SE PRINT]						
CURRENT ZONING	3	CURRENT USE						
PROPOSED ZONING		PROPOSED USE						
ACREAGI	LOTS [CURRENT		LOTS	PROPOSED]				
REGARD TO ITS .	D PLATS: BY CHECKING THIS BOX YOU ACKNOWLEDGE TO APPROVAL PROCESS, AND FAILURE TO ADDRESS ANY OF DENIAL OF YOUR CASE.	HAT DUE TO THE PASSAGE STAFF'S COMMENTS BY THE	E OF <u>HB3167</u> THI E DATE PROVIDE	E CITY NO LONG D ON THE DEVI	GER HAS FLE ELOPMENT CA	XIBILITY WITH ALENDAR WILL		
OWNER/APPLIC	ANT/AGENT INFORMATION [PLEASE PRINT/CH	ECK THE PRIMARY CONTAC	T/ORIGINAL SIG	NATURES ARE F	REQUIRED]			
OWNER	JABRE REALTY	☐ APPLICANT						
CONTACT PERSON	John Habranan	CONTACT PERSON						
ADDRESS	30 getany DALE LEWE	ADDRESS						
CITY, STATE & ZIP	ROGEWAU 7× 75032	CITY, STATE & ZIP						
PHONE	911.635.0063	PHONE	Augus					
E-MAIL	Jeth (40514201002.1	E-MAIL						
NOTARY VERIFIC BEFORE ME, THE UNDER STATED THE INFORMATI	CATION [REQUIRED] RSIGNED AUTHORITY, ON THIS DAY PERSONALLY APPEARED ON ON THIS APPLICATION TO BE TRUE AND CERTIFIED THE	FOLLOWING:	bulon.	[OWNER] 1	THE UNDERS	IGNED, WHO		
"I HERERY CERTIFY THAT	I AM THE OWNER FOR THE PURPOSE OF THIS APPLICATION: AL	LINEORMATION SURMITTED I	JEDEIN IS TOLIE A	ND CODDECT: AL	IN THE ADDLIC	ATION FEE OF		

TO COVER THE COST OF THIS APPLICATION, HAS BEEN PAID TO THE CITY OF ROCKWALL ON THIS THE BY SIGNING THIS APPLICATION, I AGREE THAT THE CITY OF ROCKWALL (I.E. "CITY") IS AUTHORIZED AND PERMITTED TO PROVIDE

INFORMATION CONTAINED WITHIN THIS APPLICATION TO THE PUBLIC. THE CITY IS ALSO AUTHORIZED AND PERMITTED TO REPRODUCE ANY COPYRIGHTED INFORMATION SUBMITTED IN CONJUNCTION WITH THIS APPLICATION, IF SUCH REPRODUCTION IS ASSOCIATED OR IN RESPONSE TO A REQUEST

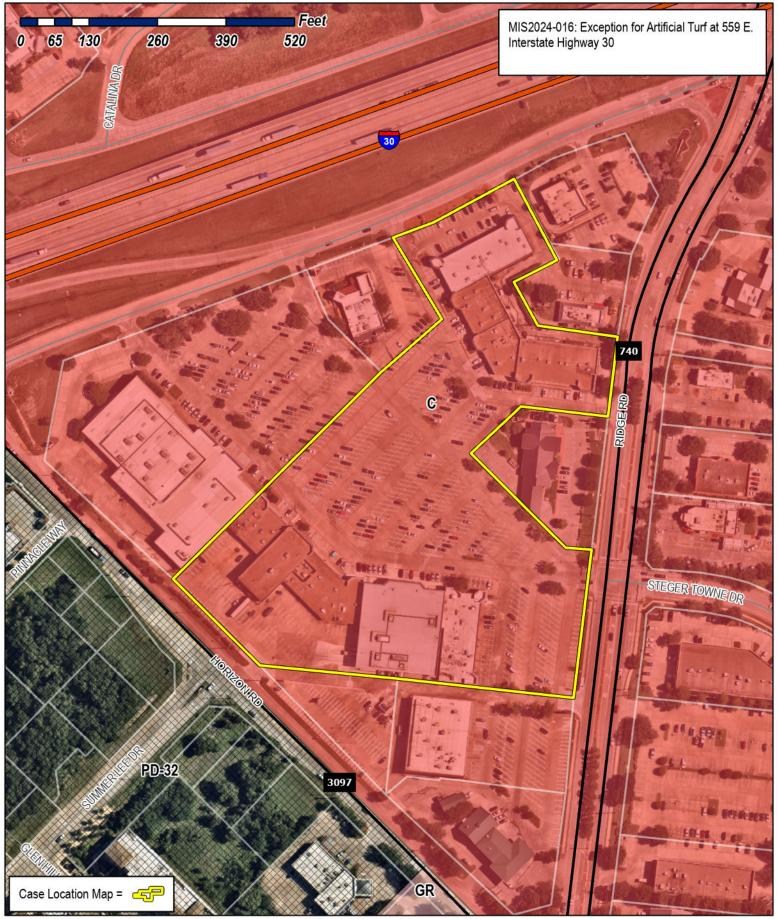
GIVEN UNDER MY HAND AND SEAL OF OFFICE ON THIS THE

OWNER'S SIGNATURE

NORMHOL SIMAL Notary Public STATE OF TEXAS My Comm. Exp. 03-09-26 -Notary ID #_12398679-A

NOTARY PUBLIC IN AND FOR THE STATE OF TEXAS

DEVELOPMENT APPLICATION • CITYOF ROCKWALL • 385 SOUTH GOLIAD STREET • ROCKWALL, TX 75087 • [P] (972) 771-7745 Page 48 of 112





City of Rockwall Planning & Zoning Department 385 S. Goliad Street Rockwall, Texas 75087

(P): (972) 771-7745 (W): www.rockwall.com

The City of Rockwall GIS maps are continually under development and therefore subject to change without notice. While we endeavor to provide timely and accurate information, we make no guarantees. The City of Rockwall makes no warranty, express or implied, including warranties of merchantability and fitness for a particular purpose. Use of the information is the sole responsibility of the user.











City of Rockwall Planning & Zoning

I request a variance for the application of artificial turf on parking lot islands in the Rockwall Village shopping center located on the corner of Ridge Road & Interstate 30.

The use of this material aids in the maintenance and cleanliness of not only the shopping center, but more importantly the cleanliness of the businesses in close proximity. Retail customers are no longer bringing in additional dust and debris into the suites. This is not only beneficial to the business but essential when it comes to controlling allergens and airborne bacteria that is normally associated with natural plantings. This also helps to create a lush landscape feeling which is part of the visual appeal to consumers spending their money in local stores, but to the owners themselves and seeing added value in executing and renewing leases in this location.

Although this application has already been installed I wish for the board to make an exception and use this location as a case study for additional requests in the future of Rockwall.

Sincerely,

John Hagaman

What Haddeller





Test Report No.: 70.431.23.16030.02

Date: 2023-11-10

Applicant: TURF DISTRIBUTORS

Address: 42505 RIO NEDO, TEMECULA, CA 92590

Product Name: ARTIFICIAL GRASS

Model No . Eco 85 Silver Putt, Eco 48 Silver, Eco 108 Gold, Eco 59 Silver Hybrid, Eco 94

> Gold, Eco 96 Gold, EVO001, EVO002, EVO003, EVO004, EVO005, EVO006, So Natural 70, Eco 72 Silver, Eco 74 Silver, Eco 82 Silver, So Natural 90, Eco 56 Silver

Natural 105

2023-10-24 Receipt Date of Sample:

2023-10-24 ~ 2023-11-10 Date of Testing:

Sample Submitted: The sample(s) was (were) submitted by applicant and identified.

Test Result: Refer to the data listed in following pages

Test Item Conclusion 1. Client's Requirement-PFCAs Content Pass

Remarks: 1. MDL = Method Detection Limit

2. ND = Not Detected (<MDL)

3. ≤ Less than

4. 1 mg/kg = 1 ppm = 0.0001%

TÜV SÜD Certification and Testing (China) Co., Ltd. Shanghai Branch

Testing Center Prepared by:

Jenny Yao **Technical Engineer** Authorized by:

Sawyer Tang Technical Manager

Note:

(1)

The TÜV SÜD Certification and Testing (China) Co., Ltd. "General Terms & Conditions" applied.

Any use for advertising purposes must be granted in writing. This technical report may only be quoted in full. This report is the result of a single examination of the object in question and is not generally applicable evaluation of the quality of other products in regular production. For further details, please see "Testing and certification regulation", chapter A-3.4

For full version, please visit: EN: https://www.tuvsud.cn/zh-cn/resource/terms-and-conditions-en; SCN: https://www.tuvsud.cn/zh-cn/terms-andconditions ; TCN: https://www.tuvsud.com/zh-tw/terms-and-conditions

The results relate only to the Items tested.

The test report shall not be reproduced except in full without the written approval of the laboratory

Disclaimer Measurement Uncertainty:

Unless otherwise agreed upon, Pass or Fail verdicts are given based on the measured values without any considerations of measurement uncertainties. Please note, every test method has a measurement uncertainty which has been evaluated by the laboratory according to ISO/IEC 17025 requirements. By taking measurement uncertainties into account it might happen that measured values can neither be assessed as Pass nor as Fail.

TÜV SÜD Certification and Testing (China) Co., Ltd. Shanghai Branch, Testing Center

Duhui Road, Minhang District, Shanghai

Building B,C, No. 1999 and Building D, No. 2059,

Phone: +86 21 60376300 Fax: +86 21 60376350 http://www.tuvsud.com

Read Office:

TÜV SÜD Certification and Testing (China) Co., Ltd.

Shanghai Branch, TÜV SÜD Group

Floor 11-12, No 151, Hengtong Road, Jing'an District, Shanghai

Page 1 of 44





No.: 70.300.23.10245.01 R1 Test Report

Dated: 2023-10-24



	-7	7	-	-	_	•	•
- 63	ro	a	te	ė	m	hi	'n
- 14	15	u	w	S::	Sa:	ш	и

PFOS, its salts and related compounds	3				
Perfluorooctanesulfonic acid (PFOS)		1763-23-1	mg/kg	0.01	ND
Note 1					
N-ethylperfluoro-1-octanesulfonamide (N-	EtFOSA)	4151-50-2	mg/kg	0.01	ND
N-methylperfluoro-1-octanesulfonamide (N-MeFOSA)		31506-32-8	mg/kg	0.01	ND
2-(N-ethylperfluoro-1-octanesulfonamido (N-EtFOSE))-ethanol	1691-99-2	mg/kg	0.01	ND
2-(N-methylperfluoro-1-octanesulfonamio (N-MeFOSE)	io)-ethanol	24448-09-7	mg/kg	0.01	ND
Perfluorooctane Sulfonamide (PFOSA)	Note 25	754-91-6	mg/kg	0.01	ND
Sum of Perfluorooctane sulfonates (PFO: derivatives	S) and its		mg/kg	-	ND
PFOA, its salts					
Perfluorooctanoic acid (PFOA)	Note 2	335-67-1	mg/kg	0.01	ND
PFOA-related compound					
1H,1H,2H,2H-Perfluorodecanesulfonic acid FTS) Note 3	d (8:2	39108-34-4	mg/kg	0.01	ND
Methyl perfluorooctanoate (Me-PFOA)		376-27-2	mg/kg	0.1	ND
Ethyl perfluorooctanoate (Et-PFOA)		3108-24-5	mg/kg	0.1	ND
1H,1H,2H,2H-Perfluorodecyl acrylate (8:2	FTA)	27905-45-9	mg/kg	0.1	ND
Note 3					



PFAS FREE Products

Test Report	No.: 70.3	00.23.102	245.01 R1			SUD
The second second	Dated: 2023	3-10-24				5
Test Item(s)	Dated. 2020	-10-24	CAS NO.	<u>Unit</u>	MDL	OO1
1H,1H,2H,2H-Perfluoro	idecyl methacrylatiote 3	e (8:2	1996-88-9	mg/kg	0.1	ND
Perfluoro-1-iodooctane	(PFOI)		507-63-1	mg/kg	0.1	ND
2H,2H Perfluorodecan	e Acid (H₂PFDA /	8:2 FTCA)	27854-31-5	mg/kg	0.01	ND
Note 3, No 1H,1H,2H,2H-Perfluoro Note 3	DESCRIPTION	ТОН)	678-39-7	mg/kg	0.1	ND
Sum of PFOA-related	compounds			mg/kg	12	ND
C9-C14 PFCA, their s	1000			55(5)		
Perfluorononane Acid	(PFNA)	Note 4	375-95-1	mg/kg	0.01	ND
Perfluorodecane Acid	(PFDA)	Note 4	335-76-2	mg/kg	0.01	ND
Perfluoroundecanoic A	Acid (PFUnDA)		2058-94-8	mg/kg	0.01	ND
Perfluorododecanoic A Note 4	Acid (PFDoDA)		307-55-1	mg/kg	0.01	ND
Perfluorotridecanoic A	cid (PFTrDA) N	ote 24	72629-94-8	mg/kg	0.01	ND
Perfluorotetradecanoio	c Acid (PFTDA)		376-06-7	mg/kg	0.01	ND
Perfluoro-3,7-dimethyl	loctanoic Acid (PF	-3,7-DMOA)	172155-07-6	mg/kg	0.01	ND
Sum of C9-C14 PFCA	, their salts			mg/kg		ND
C9 C14 PFCA relate	ed substances					
Perfluorodecane sulfo Note 10	nic Acid (PFDS)		335-77-3	mg/kg	0.01	ND
1H,1H,2H,2H-Perfluoro	-1-dodecanol (10:	2 FTOH)	865-86-1	mg/kg	0.1	ND
1H,1H,2H,2H-Perfluoro	dodecylacrylate (1	10:2 FTA)	17741-60-5	mg/kg	0.1	ND
1-lodo-1H,1H,2H,2H-pe	erfluorodecane (8:	2 FTI)	2043-53-0	mg/kg	0.1	ND
1H, 1H, 2H, 2H-Perfluor	odecyltriethoxysila	ne (8:2	101947-16-4	mg/kg	0.1	ND
FTSi(OC ₂ H ₄) ₃) 2H,2H,3H,3H-Perfluoro		(H4PFUnDA	34598-33-9	mg/kg	0.01	ND
/ 8:3 FTCA) 1H,1H,2H,2H-Perfluoro FTMA)	Note 12 dodecyl methacry	late (10:2	2144-54-9	mg/kg	0.1	ND
1H,1H,2H,2H-perfluor	ntetradecan_1 cl/1	2-2 FTOH\	39239-77-5	mg/kg	0.1	ND
1H,1H,2H,2H-Perfluoro (10:2FTS)			120226-60-0	mg/kg	0.01	ND
1H,1H,2H,2H-Perfluoro	dodecyl iodide (10	0:2 FTI)	2043-54-1	mg/kg	0.1	ND
1H,1H,2H,2H-Perfluoro			30046-31-2	mg/kg	0.1	ND
1H,1H,2H,2H-Perfluoro FTS) Note	decanesulfonic ad	200000000000000000000000000000000000000	39108-34-4	mg/kg	0.01	ND



Test Report	No.: 70.3	800.23.102	45.01 R1			TUV
D	ated: 202	3-10-24				Greater Chin
Test Item(s)			CAS NO.	Unit	MDL	001
1H,1H,2H,2H-Perfluorode Note 3	cyl acrylate (8	2 FTA)	27905-45-9	mg/kg	0.1	ND
1H,1H,2H,2H-Perfluoroder FTMA) Note	3	MARITHEE	1996-88-9	mg/kg	0.1	ND
2H,2H Perfluorodecane A Note 3, Note	The state of the s	/8:2FTCA)	27854-31-5	mg/kg	0.01	ND
1H,1H,2H,2H-Perfluoro-1- Note 3		FTOH)	678-39-7	mg/kg	0.1	ND
Sum of C9-C14-related s	ubstances			mg/kg	S-31	ND
PFHxS, its salts						
Perfluorohexanesulfonic Note 7	acid (PFHxS)		355-46-4	mg/kg	0.01	ND
PFHxS-related compour	nds					
N-Methylperfluoro-1-hexar (N-Me-FHxSA)	ne sulfonamid	e:	68259-15-4	mg/kg	0.01	ND
N-[3-(dimethylamino)prop tridecafluorohexanesulpho		P-FHxSA)	50598-28-2	mg/kg	0.01	ND
Perfluorohexane sulfonar	mide (PFHxSA	()	41997-13-1	mg/kg	0.01	ND
2-[methyl](tridecafluorohe) acrylate)) (N-MeFHSEA) Other PFAS	(yl) sulphonyl	amino]ethyl	67584-57-0	mg/kg	0.5	ND
Perfluorobutane acid (PF	BA)	Note 13	375-22-4	mg/kg	0.01	ND
Perfluorobutanesulfonic a Note 5	acid (PFBS)		375-73-5	mg/kg	0.01	ND
1,1,2,2,3,3,4,4,4-nonafluc (2-hydroxyethyl)-N-methy		phonamide	34454-97-2	mg/kg	0.01	ND
(PFBS-NC ₃ H ₈ O) Perfluoropentane acid (P	FDeA)	Note 17	2706-90-3	mg/kg	0.01	ND
Perfluorohexane acid (PF		Note 6	307-24-4	mg/kg	0.01	ND
Perfluoroheptane acid (P		Note 14	375-85-9	mg/kg	0.01	ND
Perfluoroheptanesulfonic Note 8			375-92-8	mg/kg	0.01	ND
7H-Dodecanefluoroheptan	e acid (7HPF	HpA)	1546-95-8	mg/kg	0.01	ND
1H,1H,2H,2H-Perfluorooct FTS) Note 26		100000000000000000000000000000000000000	27619-97-2	mg/kg	0.01	ND
1H,1H,2H,2H-Perfluorooct	ylacrylate (6:2	FTA)	17527-29-6	mg/kg	0.1	ND
1H,1H,2H,2H-Perfluoro-1-	5 287/50/70		2043-47-2	mg/kg	0.1	ND
1H,1H,2H,2H-Perfluoro-1-	octanol (6:2 F	ТОН)	647-42-7	mg/kg	0.1	ND
2,3,3,3-tetrafluoro-2-(hep acid, its salts and its acyl Note 9	tafluoropropo	y) propionic	13252-13-6	mg/kg	0.01	ND



PFAS FREE Products

Test Report No.: 70.300.23.10	245.01 R1			SUD
Dated: 2023-10-24				Greater Ch
Test Item(s)	CAS NO.	Unit	MDL	001
1H, 1H, 2H, 2H-Perfluorohexanesulfonic Acid (4:2 FTS)	757124-72-4	mg/kg	0.01	ND
Perfluorooctane sulfonamidoacetic acid (FOSAA)	2806-24-8	mg/kg	0.01	ND
N-Methylperfluoro-1-octanesulfonamidoacetic acid (N-MeFOSAA)	2355-31-9	mg/kg	0.01	ND
N-Ethylperfluorooctane sulfonamidoacetic acid (N-EtFOSAA)	2991-50-6	mg/kg	0.01	ND
Perfluoropentane sulfonic acid (PFPeS) Note 18	2706-91-4	mg/kg	0.01	ND
Perfluorononane sulfonic acid (PFNS) Note 19	68259-12-1	mg/kg	0.01	ND
Perfluoroundecane sulfonic acid (PFUnDS) Note 16	749786-16-1	mg/kg	0.01	ND
Perfluorododecane sulfonic acid (PFDoDS) Note 20	79780-39-5	mg/kg	0.01	ND
Perfluorotridecane sulfonic acid (PFTrDS) Note 21	791563-89-8	mg/kg	0.01	ND
2-Perfluorohexyl ethanoic acid (6:2 FTCA)	53826-12-3	mg/kg	0.01	ND
3-Perfluoropentyl propanoic acid (5:3 FTCA)	914637-49-3	mg/kg	0.01	ND
Perfluorohexadecanoic Acid (PFHxDA)	67905-19-5	mg/kg	0.01	ND
Perfluorooctadecanoic Acid (PFODA)	16517-11-6	mg/kg	0.01	ND
bis(3,3,4,4,5,5,6,6,7,7,8,8,9,9,10,10,10-heptadecafi orodecyl) hydrogen phosphate (8:2 diPAP)	u 678-41-1	mg/kg	0.01	ND
Note 15 1H,1H,2H,2H-Perfluorooctyl methacrylate (62 FTMA)	2144-53-8	mg/kg	0.1	ND
4,8-Dioxa-3H-perfluorononanoic acid (ADONA)	919005-14-4	mg/kg	0.01	ND
Perfluoro-3-methoxypropanoic acid (PFMPA)	377-73-1	mg/kg	0.01	ND
Perfluorodecyl iodide (PFDI)	423-62-1	mg/kg	0.1	ND
Perfluoro-4-methoxybutanoic acid (PFMBA)	863090-89-5	mg/kg	0.01	ND
Nonafluoro-3,6-dioxaheptanoic acid (NFDHA)	151772-58-6	mg/kg	0.01	ND
9-Chlorohexadecafluoro-3-oxanonane-1-sulfonic acid (9CI-PF3ONS)	756426-58-1	mg/kg	0.01	ND
11-Chloroeicosafluoro-3-oxaundecane-1-sulfonic acid (11CI-PF3OUdS)	763051-92-9	mg/kg	0.01	ND
Perfluoro(2-ethoxyethane)sulfonic acid (PFEESA)	113507-82-7	mg/kg	0.01	ND
3-Perfluoropropyl propanoic acid (3:3FTCA)	356-02-5	mg/kg	0.01	ND
3-Perfluoroheptyl propanoic acid (7:3FTCA)	812-70-4	mg/kg	0.01	ND
Perfluoropentadecanoic Acid (PFPeDA)	141074-63-7	mg/kg	0.1	ND



PFAS FREE Products

Test Report No.: 70.300.23.10245.01 R1

Dated: 2023-10-24

Dateu. 2023-10-24				Greater China
Test Item(s)	CAS NO.	Unit	MDL	001
1H,1H,2H,2H-Perfluorohexyl methacrylate (4:2	1799-84-4	mg/kg	0.1	ND
FTMA)				
2-(N-ethylperfluorooctanesulfamido) ethyl acrylate (EtFOSAC)	423-82-5	mg/kg	0.1	ND
1H,1H,2H-Heptadecafluoro-1-decene (PFDE)	21652-58-4	mg/kg	0.1	ND
Perfluorooctyl triethoxysilane (POTS)	51851-37-7	mg/kg	0.1	ND
Perfluorododecyl iodide (PFDoDI)	307-60-8	mg/kg	0.1	ND
11H-Perfluoroundecanoic acid (11H-PFUnDA)	1765-48-6	mg/kg	0.1	ND

Notes:

Note 23

(1)PFOS refer to its salts/derivative including

PFOS-K CAS No.: 2795-39-3
PFOS-Li CAS No.: 29457-72-5
PFOS-Na CAS No.: 4021-47-0
PFOS-NH₄ CAS No.: 29081-56-9

PFOS-NH₂(C₂H₄OH)₂ CAS No.: 70225-14-8

PFOS-N(C₂H₆)₄ CAS No.: 56773-42-3

PFOS-N(C10H21)2(CH3)2 CAS No.: 251099-16-8

POSF CAS No.: 307-35-7

POSF-Mg CAS No.: 91036-71-4

(2)PFOA refer to its salts/derivative including

PFOA-Na CAS No.: 335-95-5
PFOA-K CAS No.: 2395-00-8
PFOA-Ag CAS No.: 335-93-3
PFOA-F CAS No.: 335-66-0
APFO CAS No.: 3825-26-1
PFOA-Li CAS No.: 17125-58-5

(3) PFAS classified as both PFOA-related compounds and C9-C14 PFCA-related substances.

8:2 FTS refer to its salts including 8:2 FTS-K CAS No.: 438237-73-1 8:2 FTS-NH₄ CAS No.: 149724-40-3

8:2 FTS-Na CAS No.: 27619-96-1

(4)PFNA refer to its salts including PFNA-Na CAS No.: 21049-39-8

Laboratory: TÖV SOD Certification and Teeting (China) Co., Lfd. Shanghal Branch, Teeting Center No. 1999, Do Hul Road, Minhang District, Shanghal Phone: +86 21 60376300 Fax: +86 21 60376350 http://www.fuvsud.com

Regd. Office: TOV SOD Certification and Teeting (China) Co., Ltd. Shanghai Branch, TOV SOD Group Fixor 11-12, No 151, Hengtong Road, Jing'an Dietrict, Shanghai



Test Report No.: 70.300.23.10245.01 R1

Dated: 2023-10-24

PFNA-NH4 CAS No.: 4149-60-4

PFNA-K CAS No.: 21049-38-7

PFNA-Li CAS No.: 60871-92-3

PFNA-Aq CAS No.: 7358-16-9

(5)PFDA refer to its salts including

PFDA-Na CAS No. 3830-45-3

PFDA-NH₄ CAS No: 3108-42-7

PFDA-K CAS No: 51604-85-4

PFDA-Ag CAS No: 5784-82-7

PFDA-Li CAS No: 84743-32-8

(6)PFDoDA refer to its salts including

PFDoDA-NH₄ CAS No: 3793-74-6

PFDoDA-Na CAS No: 60872-01-7

(7)PFBS refers to its salts/derivative including

PFBS-K CAS No.: 29420-49-3

PFBS-H₂O CAS No.: 59933-66-3

PFBS-Li CAS No.: 131651-65-5

TPS-PFBS CAS No.: 144317-44-2

PFBS-S(CH₅)₂C₄H₆ CAS No.: 220133-51-7

PFBS-P(C₄H₄)₄ CAS No.: 220689-12-3

PFBS-N(C2He). CAS No.: 25628-08-4

PFBS-F CAS No.: 375-72-4

PFBS-NC₄H₉O CAS No.: 503155-89-3

PFBS-Mg CAS No.: 507453-86-3

PFBS-NH₄ CAS No.: 68259-10-9

PFBS-SC16H29O CAS No.: 209482-18-8

PFBS-CI CAS No.: 2991-84-6

PFBS-NaCAS No.: 60453-92-1

PFBS-I(C₆H₆)₂(C₄H₆)₂ CAS No.: 194999-85-4

PFBS-NH(C₂H₈O)₂ CAS No.: 70225-18-2

(8)PFHxA refers to its salt including

APFHx CAS No.: 21615-47-4

Laboratory: TOV SOD Certification and Teeting (China) Co., Ltd. Shanghai Branch, Teeting Center No. 1999, Du Hul Road, Minhang District, Shanghai Phone : +86 21 60376300 Fax : +86 21 60376350 http://www.tuveud.com

Regd. Office: TÜV SÜD Certification and Testing (China) Co., Ltd. Shanghai Branch, TÜV SÜD Group Floor 11-12, No 151, Hengtong Road, Jing'an District, Shanghai



Greater China

Test Report No.: 70.300.23.10245.01 R1

Dated: 2023-10-24

PFHxA-Na CAS No.: 2923-26-4

PFHxA-K CAS No.: 3109-94-2

PFHxA-F CAS No.: 355-38-4

PFHxA-Ag CAS No.: 336-02-7

PFHxA-Li CAS No.: 90430-61-8

(9)PFHxS refers to its salts including

PFHxS-Na CAS No.: 82382-12-5

PFHxS-K CAS No.: 3871-99-6

PFHxS-Li CAS No.: 55120-77-9

PFHxS-NH₄ CAS No.: 68259-08-5

PFHxS-BTPP CAS No.: 1000597-52-3

PFHxS-N(C4He)+ CAS No.: 108427-54-9

PFHxS-N(C2H1)4 CAS No.: 108427-55-0

PFHxS-NC₄H₆ CAS No.: 1187817-57-7

PFHxS-(NC10H14)3C6H4 CAS No.: 1310480-24-0

PFHxS-(NC₀H₁₀)₂C₁₂H₁₂ CAS No.: 1310480-27-3 PFHxS-(NC₀H₁₀)₂C₁₇H₁₂ CAS No.: 1310480-28-4

PFHxS-C₄H₇₆O₃, CAS No.: 1329995-45-0

PFHxS-C40H10O40 CAS No.: 1329995-69-8

TPS-PFHxS CAS No.: 144116-10-9

PFHxS-C+4H31N2O2 CAS No.: 1462414-59-0

PFHxS-I(C.H.): CAS No.: 153443-35-7

PFHxS-TMA CAS No.: 189274-31-5

PFHxS-NH₂(CH₃)₃ CAS No.: 202189-84-2

PFHxS-I(C₆H₆)₂(C₄H₉)₂ CAS No.: 213740-81-9

PFHxS-Ga CAS No.: 341035-71-0

PFHxS-S(C2H1)2C6H6 CAS No.: 341548-85-4

PFHxS-Sc CAS No.: 350836-93-0

PFHxS-Nd CAS No.: 41184-65-0

PFHxS-Y CAS No.: 41242-12-0

PFHxS-S₃(C₈H₈)₄(C₈H₄)₂ CAS No.: 421555-73-9 PFHxS-I(C₈H₄)₂(C₈H₁₁)₂ CAS No.: 421555-74-0

PFHxS-F CAS No.: 423-50-7

Laboratory: TOV SOD Certification and Teeting (China) Co., Ltd. Shanghai Branch, Teeting Center

No. 1999, De Hul Road, Winhang District, Shanghal

Phone : +86 21 60376380 Fax : +86 21 60376350 http://www.huvsud.com

Regd. Office:
TÜV 50D Certification and Teeting (China) Co., Lid.
Shanghai Sreach, TÜV 50D Group
Floor 11-12, No 151, Hengtong Road, Jing'an Dietrict, Shanghai

Page 8 of 11



Test Report No.: 70.300.23.10245.01 R1

Dated: 2023-10-24

PFHxS-S(C₆H₄)₅(C₄H₆)₅ CAS No.: 425670-70-8

PFHxS-Zn CAS No.: 70136-72-0

PFHxS-NH(C2H4O)2 CAS No.: 70225-16-0

PFHxS-N(C2He)s CAS No.: 72033-41-1

PFHxS-I(C₆H₄)₂(C₄H₁)₂ CAS No.: 866621-50-3

PFHxS-S(C₄H₆)₂C₇H₇ CAS No.: 910606-39-2

PFHxS-S(C₀H₁)₂C₁₀H₁O₂ CAS No.: 911027-68-4

PFHxS-Cs CAS No.: 92011-17-1

PFHxS-SC2eH31O4 CAS No.: 928049-42-7

PFHxS-CI CAS No.: 55591-23-6

(10) PFHpS refers to its salts including

PFHpS-Na CAS No.: 21934-50-9

PFHpS-K CAS No.: 60270-55-5

PFHpS-NH4 CAS No.: 68259-07-4

PFHpS-Li CAS No.: 117806-54-9

(11) HFPO-DA refers to its salts including

HFPO-DA-NH₄ CAS No.: 62037-80-3

HFPO-DA-K CAS No.: 67118-55-2

HFPO-DA-F CAS No.: 2062-98-8

(12) PFDS refer to its salts including

PFDS-Na CAS No.: 2806-15-7 PFDS-K CAS No.: 2806-16-8

PFDS-NH4 CAS No.: 67906-42-7

(13) H2PFDA / 8:2 FTCA refer to its salt/derivative

including

8:2 FTCA-P(C4H+)+ CAS No.: 882489-14-7

(14) H4PFUnDA/ 8:3 FTCA refer to its salts including

H4PFUnDA-K CAS No.: 83310-58-1

(15) PFBA refers to its salts including

PFBA-NH₄ CAS No.: 10495-86-0

PFBA-Na CAS No.: 2218-54-4

PFBA-K CAS No.: 2966-54-3

PFBA-Ag CAS No.: 3794-64-7

Laboratory: TOV SOD Certification and Teeting (China) Co., Ltd. Shanghai Branch, Teeting Center

No. 1999, Du Hul Road, Minhang District, Shanghai

Phone : +86 21 60376300 Fax : +86 21 60376350 http://www.fuvsud.com Regd. Office:
TOV 30D Certification and Teeting (China) Co., Ltd.
Thanghai Branch, TOV 50D Group
Floor 11-12, No 151, Hengtong Road, Jing'an District, Shanghai

Page 9 of 11





Greater China

Test Report No.: 70.300.23.10245.01 R1

Dated: 2023-10-24

PFBA-Li CAS No.: 4146-76-3

(16) PFHpA refers to its salts including

PFHpA-Na CAS No.: 20109-59-5

PFHpA-K CAS No.: 21049-36-5

PFHpA-NH₄ CAS No.: 6130-43-4

PFHpA-Cs CAS No.: 171198-24-6

PFHpA-Ag CAS No.: 424-05-5

PFHpA-Li CAS No.: 60871-90-1

(17) 8:2diPAP refers to its salts including

8:2diPAP-Na CAS No.: 114519-85-6

(18) PFUnDS refers to its salts including

PFUnDS-Na CAS No.: 441296-91-9 (anion)

(19) PFPeA refers to its salts including

PFPeA-Na CAS No.: 2706-89-0

PFPeA-K CAS No.: 336-23-2

PFPeA-NH₄ CAS No.: 68259-11-0

PFPeA-Li CAS No.: 198482-22-3

PFPeA-Aq CAS No.: 2795-30-4

(20) PFPeS refers to its salts including

PFPeS-Na CAS No.: 630402-22-1

PFPeS-K CAS No.: 3872-25-1

PFPeS-NH4 CAS No.: 68259-09-6

(21) PFNS refers to its salts including

PFNS-Na CAS No.: 98789-57-2

PFNS-NH₄ CAS No.: 17202-41-4

PFNS-K CAS No.: 29359-39-5

(22) PFDoDS refers to its salts including

PFDoDS-Na CAS No.: 1260224-54-1

(23) PFTrDS refers to its salts including

PFTrDS-Na CAS No.: 174675-49-1

(24) PFUnDA refers to its salts including

PFUnDA-Na CAS No.: 60871-96-7

PFUnDA-NH4 CAS No.: 4234-23-5

Laboratory: TÜV SÜD Cerification and Testing (China) Co., Ltd. Shanghai Branch, Testing Center No. 1959, Du Hui Road, Winhang Dietrict, Shanghai Phone : +86 21 60376300 Fax : +86 21 60376350 http://www.fuvsud.com

Ragd. Office: TÜV SÜD Certification and Teeting (China) Co., Lid. Shanghai Branch, TÜV SÜD Group Ficor 11-12, No 151, Hengtong Road, Jing'an Diefrict, Shanghai



Greater China

Test Report No.: 70.300.23.10245.01 R1

Dated: 2023-10-24

PFUnDA-K CAS No.: 30377-53-8

(25) 11H-PFUnDA refers to its salts including

11H-PFUnDA-K CAS No.: 307-71-1

11H-PFUnDA-NH4 CAS No.: 5081-02-7

(26) PFTrDA refers to its salts including

PFTrDA-NH4 CAS No.: 4288-72-6

(27) PFOSA refers to its salts including

PFOSA-Li CAS No.: 76752-79-9

(28) 6:2 FTS refers to its salts including

6:2 FTS-Na CAS No.: 27619-94-9

6:2 FTS-K CAS No.: 59587-38-1

6:2 FTS-NH₄ CAS No.: 59587-39-2

Remark: Unless otherwise stated, the decision rule for conformity reporting is based on Binary Statement for

Simple Acceptance Rule (w = 0) stated in ILAC-G8:09/2019.

- End of Test Report -

Laboratory: TOV SOD Certification and Teeting (China) Co., Ltd. Shanghal Branch, Teeting Center No. 1999, Du Hut Road, Winhang Dietrict, Shanghal Phone : +86 21 60376300 Fax : +86 21 60376350 http://www.fuvsud.com

Regd. Office: TÜV SÜD Certification and Testing (China) Co., Ltd. Shanghai Branch, TÜV SÜD Group Fixor 11-12, No 151, Hengtong Road, Jing'an District, Shanghai



CITY OF ROCKWALL

PLANNING AND ZONING COMMISSION MEMORANDUM

PLANNING AND ZONING DEPARTMENT

385 S. GOLIAD STREET • ROCKWALL, TX 75087

PHONE: (972) 771-7745 • EMAIL: PLANNING@ROCKWALL.COM

TO: Planning and Zoning Commission

FROM: Angelica Guevara, Planning Technician

DATE: June 25, 2024

SUBJECT: MIS2024-013; Exception Request for 559 E. IH-30 (i.e. Rockwall Village Shopping Center)

The applicant, John Hagaman of Sabre Realty, is requesting the approval of an exception to the landscape material requirements stipulated by Article 08, Landscape and Fence Standards, of the Unified Development Code (UDC) to allow the installation of artificial or synthetic plant materials (i.e. artificial turf/grass). The subject property is located on a 10.104-acre parcel of land (i.e. Lot 3 of the Carlisle Plaza Addition), is zoned Commercial (C) District, is situated within the IH-30 Overlay (IH-30 OV) District and the Scenic Overlay (SOV) District, and is addressed as 559 E. IH-30. The applicant's letter indicates that artificial turf was installed in some areas on the subject property over two (2) years ago, and is requesting that these areas remain in place (see Figure 1).





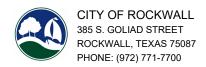




FIGURE 1: PHOTOS PROVIDED BY THE APPLICANT OF THE AREAS WITH ARTIFICIAL TURF

According to Section 04, Landscape Materials, of Article 08, Landscape and Fence Standards, of the Unified Development Code (UDC), "(a)rtificial or synthetic plant materials (e.g. artificial grass, turf, trees shrubs) shall be prohibited on all non-residentially zoned property however, the Planning and Zoning Commission can grant an Exception in accordance with the procedures contained in Article 09.01, Exceptions to the General Standards, of Article 11, Development Applications and Review Procedures, of the Unified Development Code (UDC) where it is found that the artificial plant materials are integral to the operations of the proposed non-residential land use or where it will serve as an on-site amenity to the non-residential land use." As previously stated, the artificial turf was placed on the areas shown above approximately two (2) years ago due to the areas being high pedestrian traffic areas or unable where grass has been difficult to establish. The applicant has also indicated that this is more aesthetically pleasing and that water runoff has not been affected by the installation of the artificial turf. In addition, the applicant has stated that the artificial turf helps reduce the amount of dust and debris being brought into tenant's stores in the shopping center. With this being said, the approval of an exception to the landscape material requirements is a discretionary decision for the Planning and Zoning Commission. Should the Planning and Zoning Commission have any questions concerning the applicant's request, staff will be available at the meeting on June 25, 2024.

PROJECT COMMENTS



DATE: 6/21/2024

PROJECT NUMBER: MIS2024-013

PROJECT NAME: Exception to Artificial Turf at 559 E I-30

SITE ADDRESS/LOCATIONS: 559 E INTERSTATE 30

CASE CAPTION: Discuss and consider a request by John Hagaman of Sabre Realty for the approval of a Miscellaneous Case for an Exception to

allow artificial or synthetic plant materials on a 10.104-acre parcel of land identified as Lot 3 of the Carlisle Plaza Addition, City of

Rockwall, Rockwall County, Texas, zoned Commercial (C) District, situated within IH-30 Overlay (IH-30 OV) District and the Scenic

Overlay (SOV) District, addressed as 559 E. IH-30, and take any action necessary.

DEPARTMENT	REVIEWER	DATE OF REVIEW	STATUS OF PROJECT
ENGINEERING	Madelyn Price	06/18/2024	Approved w/ Comments
06/18/2024: Please provide a s	site plan showing where these artificial turf areas	s are located. Engineering will need to ensure they a	are not on top of utility easements.
DEPARTMENT	REVIEWER	DATE OF REVIEW	STATUS OF PROJECT
BUILDING	Craig Foshee	06/17/2024	Approved w/ Comments
06/17/2024: If approved will ne	eed to obtain a permit for the artificial turf with Bu	uilding Inspection Department and must provide the	specification sheets on the turf installed.
DEPARTMENT	REVIEWER	DATE OF REVIEW	STATUS OF PROJECT
FIRE	Ariana Kistner	06/20/2024	Approved
No Comments			
DEPARTMENT	REVIEWER	DATE OF REVIEW	STATUS OF PROJECT
GIS	Lance Singleton	06/17/2024	Approved
No Comments			
DEPARTMENT	REVIEWER	DATE OF REVIEW	STATUS OF PROJECT
POLICE	Chris Cleveland	06/13/2024	Approved
No Comments			
DEPARTMENT	REVIEWER	DATE OF REVIEW	STATUS OF PROJECT
PARKS	Travis Sales	06/17/2024	Approved w/ Comments
06/17/2024: Creates additional	heat island and conflicts with the UDC		
DEPARTMENT	REVIEWER	DATE OF REVIEW	STATUS OF PROJECT
PLANNING	Angelica Guevara	06/19/2024	Approved w/ Comments

Please address the following comments (M= Mandatory Comments; I = Informational Comments)

- I.1 This is a request by request by John Hagaman of Sabre Realty for the approval of a Miscellaneous Case for an Exception to allow artificial or synthetic plant materials on a 10.104-acre parcel of land identified as Lot 3 of the Carlisle Plaza Addition, City of Rockwall, Rockwall County, Texas, zoned Commercial (C) District, situated within IH-30 Overlay (IH-30 OV) District and the Scenic Overlay (SOV) District, addressed as 559 E. IH-30.
- 1.2 For questions or comments concerning this case please contact Angelica Guevara in the Planning Department at (972) 772-6438, or email aguevara@rockwall.com.
- I.3 According to Section 04, Approved Landscape Materials, of Article 08, Landscape and Fence Standards, of the Unified Development Code (UDC), "(a)rtificial or synthetic plant materials (e.g. artificial grass, turf, trees shrubs) shall be prohibited on all non-residentially zoned property." In this case, you are requesting approval of artificial turf landscaping, which requires review by the Planning and Zoning Commission. The code goes on to state that an Exception may be granted by the Planning and Zoning Commission if it is found that the artificial plant materials are integral to the operations of the proposed non-residential land use or where it will serve as an on-site amenity to the nonresidential land use. In this case, the artificial landscaping is currently installed and requires approval by the Planning and Zoning Commission to remain in place.
- I.4 Please note the scheduled meeting for this case:
- 1) Planning & Zoning meeting will be held on June 25, 2024 at 6:00 PM in the council chambers at City Hall.
- 1.5 Please note that a representative is required to be present for the meeting to answer any questions the Planning and Zoning Commission may have regarding your request.

RO

NOTARY PUBLIC IN AND FOR THE STATE OF TEXAS

DEVELOPMENT APPLICATION

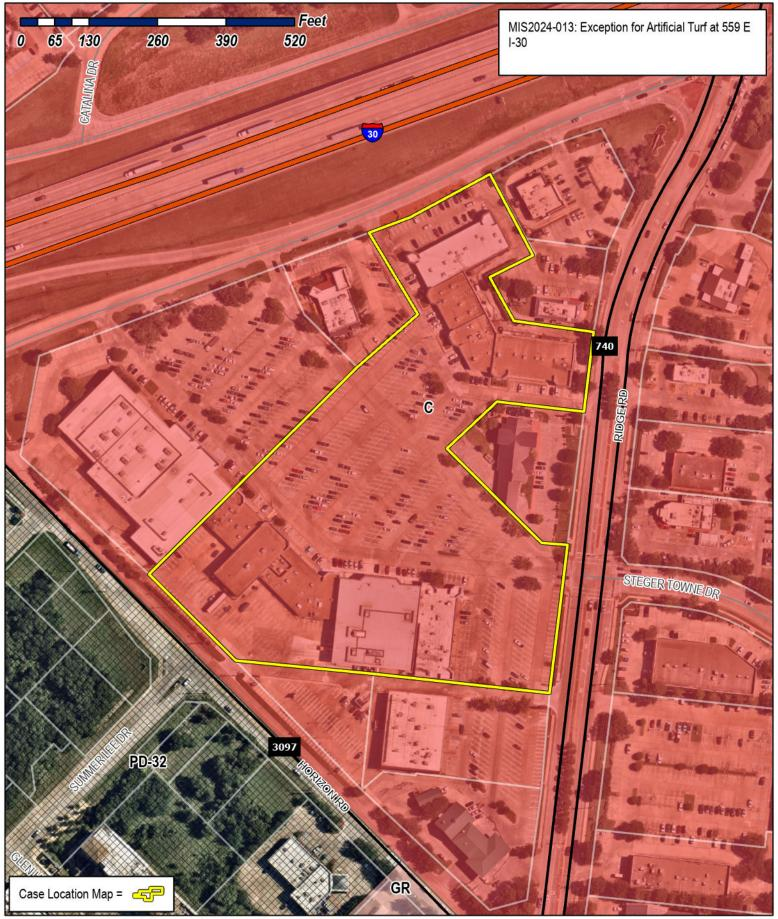
City of Rockwall Planning and Zoning Department 385 S. Goliad Street Rockwall, Texas 75087

	PLANNING & ZONING CASE NO.	
	NOTE: THE APPLICATION IS NOT CONSIDERED ACCEPTED BY THE CITY UNTIL THE PLANNING DIRECTOR AND CITY ENGINEER HAVE SIGNED BELOW.	
	DIRECTOR OF PLANNING:	
ı	CITY ENGINEER:	

PLEASE CHECK THE APPROPRIATE BOX BELOW TO INDICATE THE TYPE OF DEVELOPMENT REQUEST [SELECT ONLY ONE BOX]: **PLATTING APPLICATION FEES: ZONING APPLICATION FEES:** ☐ ZONING CHANGE (\$200.00 + \$15.00 ACRE) 1 ■ MASTER PLAT (\$100.00 + \$15.00 ACRE) 1 ☐ PRELIMINARY PLAT (\$200.00 + \$15.00 ACRE) 1 ☐ SPECIFIC USE PERMIT (\$200.00 + \$15.00 ACRE) 1 82 ☐ FINAL PLAT (\$300.00 + \$20.00 ACRE) 1 □ PD DEVELOPMENT PLANS (\$200.00 + \$15.00 ACRE) ¹ ☐ REPLAT (\$300.00 + \$20.00 ACRE) 1 OTHER APPLICATION FEES: ☐ AMENDING OR MINOR PLAT (\$150.00) ☐ TREE REMOVAL (\$75.00) ☐ PLAT REINSTATEMENT REQUEST (\$100.00) VARIANCE REQUEST/SPECIAL EXCEPTIONS (\$100.00) 2 NOTES SITE PLAN APPLICATION FEES: TIN DETERMINING THE FEE, PLEASE USE THE EXACT ACREAGE WHEN MULTIPLYING BY THE ☐ SITE PLAN (\$250.00 + \$20.00 ACRE) 1 PER ACRE AMOUNT. FOR REQUESTS ON LESS THAN ONE ACRE, ROUND UP TO ONE (1) ACRE. A \$1,000.00 FEE WILL BE ADDED TO THE APPLICATION FEE FOR ANY REQUEST THAT INVOLVES CONSTRUCTION WITHOUT OR NOT IN COMPLIANCE TO AN APPROVED BUILDING ☐ AMENDED SITE PLAN/ELEVATIONS/LANDSCAPING PLAN (\$100.00) PROPERTY INFORMATION (PLEASE PRINT) 559 E 1-30 ROCKWALL **ADDRESS** ROCKWALL VILLAGE SUBDIVISION LOT **BLOCK** GENERAL LOCATION RIDGE AT 30 ZONING, SITE PLAN AND PLATTING INFORMATION (PLEASE PRINT) **CURRENT USE CURRENT ZONING** PROPOSED ZONING PROPOSED USE **ACREAGE** LOTS [CURRENT] LOTS [PROPOSED] SITE PLANS AND PLATS: BY CHECKING THIS BOX YOU ACKNOWLEDGE THAT DUE TO THE PASSAGE OF HB3167 THE CITY NO LONGER HAS FLEXIBILITY WITH REGARD TO ITS APPROVAL PROCESS, AND FAILURE TO ADDRESS ANY OF STAFF'S COMMENTS BY THE DATE PROVIDED ON THE DEVELOPMENT CALENDAR WILL RESULT IN THE DENIAL OF YOUR CASE. OWNER/APPLICANT/AGENT INFORMATION [PLEASE PRINT/CHECK THE PRIMARY CONTACT/ORIGINAL SIGNATURES ARE REQUIRED] ☐ OWNER □ APPLICANT CONTACT PERSON CONTACT PERSON ADDRESS **ADDRESS** C 75037 CITY, STATE & ZIP CITY, STATE & ZIP 350043 PHONE PHONE E-MAIL E-MAIL NOTARY VERIFICATION IREQUIRED BEFORE ME, THE UNDERSIGNED AUTHORITY, ON THIS DAY PERSONALLY APPEARED IOWNERI THE UNDERSIGNED. WHO STATED THE INFORMATION ON THIS APPLICATION TO BE TRUE AND CERTIFIED THE FOLLOWING: "I HEREBY CERTIFY THAT I AM THE OWNER FOR THE PURPOSE OF THIS APPLICATION; ALL INFORMATION SUBMITTED HEREIN IS TRUE AND CORRECT; AND THE APPLICATION FEE OF SUBMITTED HEREIN IS TRUE AND CORRECT; AND THE APPLICATION HAS BEEN PAID TO THE CITY OF ROCKWALL ON THIS THE DAY OF DAY OF , TO COVER THE COST OF THIS APPLICATION, HAS BEEN PAID TO THE CITY OF ROCKWALL ON THIS THE DAY OF DAY OF, 20 DAY OF, 20 DAY OF ROCKWALL (I.E. "CITY") IS AUTHORIZED AND PERMITTED TO PROVIDE INFORMATION CONTAINED WITHIN THIS APPLICATION TO THE PUBLIC. THE CITY IS ALSO AUTHORIZED AND PERMITTED TO REPRODUCE ANY COPYRIGHTED INFORMATION SUBMITTED IN CONJUNCTION WITH THIS APPLICATION, IF SUCH REPRODUCTION IS ASSOCIATED OR IN RESPONSE TO A REQUEST FOR PUBLIC INFORMATION." GIVEN UNDER MY HAND AND SEAL OF OFFICE ON THIS THE Shelli McCarl Notary Public, State of Texas OWNER'S SIGNATURE

Notary 10 12680485-0

PWYF Commission Exp. 10-27-2026





City of Rockwall Planning & Zoning Department 385 S. Goliad Street

Rockwall, Texas 75087 (P): (972) 771-7745 (W): www.rockwall.com

The City of Rockwall GIS maps are continually under development and therefore subject to change without notice. While we endeavor to provide timely and accurate information, we make no guarantees. The City of Rockwall makes no warranty, express or implied, including warranties of merchantability and fitness for a particular purpose. Use of the information is the sole responsibility of the user.



Star Outdoor John Hagaman 30 Shady Dale Lane Rockwall, Texas 75032

On behalf of Sabre Realty I request a variance for the artificial turf that was installed in the Rockwall Village shopping center 2 years ago. This was placed because the areas are either high traffic or unable to grow grass.

I request that the City of Rockwall grant a variance to allow this installation to remain. Not only is this aesthetically more pleasing than anything else that could be installed, but it also helps to keep down the amount and dust and debris that are tracked into several of our tenants locations. These pieces of turf are so small that run off water will not be affected by the materials to manufacture it.

John Hagaman Star Outdoor 972-835-0083











DATE:

June 26, 2024

TO:

John Hagaman 30 Shadydale Lane Rockwall, TX 75032

FROM:

Angelica Guevara

City of Rockwall Planning and Zoning Department

385 S. Goliad Street Rockwall, TX 75087

SUBJECT:

MIS2024-013; Exception for Artificial Turf at 559 E. IH-30

Mr. Hagaman:

This letter serves to notify you that the above referenced case (*i.e. Miscellaneous Case*) that you submitted for consideration by the City of Rockwall was <u>denied</u> by the Planning and Zoning Commission on June 25, 2024. The following is a record of all recommendations and voting records:

Planning and Zoning Commission

On June 25, 2024, the Planning and Zoning Commission approved a motion to deny the <u>Miscellaneous Case</u> without prejudice by a vote of 6-0, with a vacant seat.

According to Subsection 01.05, *Reapplication*, of Article 11, *Development Applications and Review Procedures*, of the Unified Development Code (UDC), "(a) request for site plan, plat, miscellaneous case, Certificate of Appropriateness (COA), small matching grant, or building permit fee waiver which has been previously denied with prejudice by the Historic Preservation Advisory Board (HPAB), Planning and Zoning Commission, or City Council may be resubmitted within one (1) year if there is: [1] an actual change in condition relating to the lot or tract of land -- or any portion thereof -- or any surrounding properties, or [2] the new request is more restrictive or less intense than the previous request." Please note that a failure to indicate a denial is with or without prejudice in making a motion to deny a request shall be considered a denial with prejudice. Should you have any questions or concerns regarding the denial, please feel free to contact me a (972) 771-7745.

Sincerely.

Angelica Guevara, Planning Technician

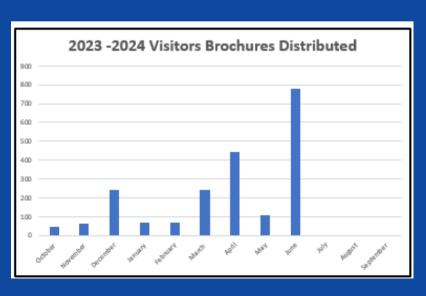
City of Rockwall Planning and Zoning Department



BY THE NUMBERS













Small & Boutique Meetings

Shows/Events Attended:

- Texas Travel Expo
 - Met one on one with travel information center representatives
- Small & Boutique Meetings Show
 - Met with multiple professional business meeting planners as they stopped by our table.
- Dallas Home & Garden Show
 - Partnered with Team Texas representatives promoting leisure tourism
- Ski Nautique Regatta
 - Hosted this conference for the fourth year at the Harbor.
- County Clerks Conference
 - Welcomed County and District Clerks from around the state.

Conferences Bid on this quarter:

- Prestige Worldwide Divers
- 2025 Pickleball Nationals
- 2025 Northstar Meetings Group
- South Central Association of Blood Banks

Upcoming Expo Shows:

- Texas Municipal League Conference Exhibitor Booth
- North Star Meetings Group



Texas Travel Expo







GROUPS ASSISTED





We were able to work with South Central Ski Nautique Regatta. Mayor Johanesen welcomed the group at their opening reception. Mayor Pro Tem Clarence Jorif and his daughter Sydney took a trip on Lake Ray Hubbard with world champion wake boarder, <u>Rusty Malinoski</u>.

The Rotary District Conference welcomed 175 attendees and each recipient received a welcome bag.

Rockwall hosted the County & District Clerks Conference.
The conference brought 370 visitors.

HEB's relocation team requested 50 welcome packets to potential businesses for their upcoming tour.











PRINT ADVERTISING

Texas Society of Association Executives



Travel Taste & Tour



Discover the unique charm of Rockwall, Texas, where adventure meets funguility in a breatrtaking landscape nestled 25 miles east of Dalfas. Escape the hustle and bustle of city life and immerse yourself in a world of natural wonders, rich history.

Rockwall boasts an array of outdoor activities sure foleight nature enthusiast of all ages. Explore the stunning shores of Lake Ray Hubbard, where fathing, boating, and water sports await. Hiller along somet tabls at Harry Myers Tak's or unwind with lessurely ploric amidd lush greenery. Hetory buffs and delight in Rockwall's storied past, where tales of te, Step back in time at the Rockwall County Historical Museum, where shibits showcase the area's ascinaring heritage. Wander through he charming streets of downtown lockwall, lined with quairs shops, oay cafes, and historic landmarks

indusje your taste buds with an eelectic outlany scene that blends southern comfort with modern flair. Savor mouthwatering barbacue at local smokehouses, sample farm totable outlane at brendy bistnos, or sip on craft cocktalls at bustling wineries.

Immerse yourself in the vibrant arts and

music, theater productions, and art galleries showcase the salents of local action and performers. From lively music festivals, such as the Concert by the Like Music Series and the San best in music, and culture to intimate concerts under the stars, there's always something exciting happening always something exciting happening

Whether you're seeking adventure, relaxation, or a bit of both, Rockwall offlers endless opportunities for unforgettable experiences. Plan your getaway today and discover the magic of this hidden gem in the heart of Survey.

2024 Issue Audience: 855,000

DFW Child



270,000 Print & Digital copies distributed



PRINT ADVERTISING

D Magazime



June Editorial 403,000 Monthly Readership 61,176 Circulation

Texas Parks & Wildlife



Summer Editorial

Meet Texas Ad



Summer Editorial 48,000 Monthly Readership 80% Meeting/Event Planners



DIGITAL ADVERTISING

Tour Texas Q3 Report



Average economic impact for each Visitor Guide sent out is \$48.* TourTexas.com has facilitated 612 Visitor Guide requests to Texas travelers on your behalf.

Total Economic impact of those requests

= \$29,376

Total Actions Taken 68,097



567 Postal Requests



45 PDF Requests



1,502 Website



55,180 Page



225 Slideshow



1,241 Facebook Click-thrus



1,256 Instagram Click-thrus 1,188
Booking
Click Thrus



807 Content Click Thrus 6,086 Article Views



BLOG RESULTS

Attractions in Rockwall

(individual page)

Total Actions Taken 20,559



332



19.015





274



263



353

Rockwall (individual page)

Total Actions Taken 18,021



363



16,525 Page Views



274



112



281



281 Instagram Click-thrus





185 Content Click Thrus

Events in Rockwall (individual page)

Total Actions Taken 9,511



306



282



8,126







250 Content Click Thrus



276

Things to Do in Rockwall

(individual page)

Total Actions Taken 12,743



322

285





11,514





56 Slideshow Views



19 Content Click Thrus



276 Facebook Click-thrus



SOCIAL MEDIA METRICS



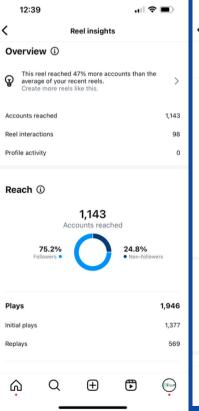


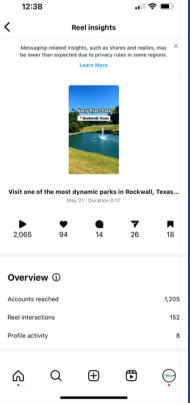
Current Social Media Platforms

- Facebook
- Instagram
- LinkedIn

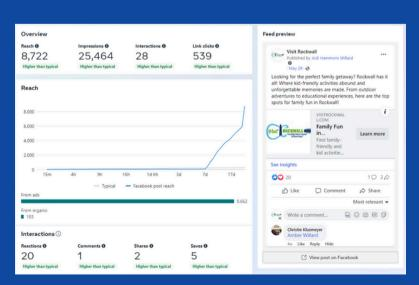














CITY LED INFLUENCER EVENT









We partnered with the City Leadership hosting Influencers at this year's Red Concert. We provided welcome bags and local information for each influencer.



TOURISM FRIENDLY DESIGNATION





For Immediate Release

Jodi Willard, Visit Rockwall 972-771-5733 iodi@visitrockwall.com

Rockwall Pursues Tourism Friendly Community Designation

Rockwall, Texas — June 14, 2024 — Visit Rockwall is excited to announce its pursuit of the Tourism Friendly Community designation, a new initiative designed to foster tourism as a vital economic development strategy across Texas. The Rockwall Gity Council will formally recognize this commitment with a proclamation at the upcoming City Council meeting on Monday June 17th, 2024.

The Tourism Friendly Certified Community Program, established by the State Tourism Office, aims to support and encourage communities to leverage tourism for economic growth. This program provides valuable resources and guidance throughout a yearlong certification process. Rockwall is currently at the City Proclamation Stage, with the goal of completing this step by July.

Visit Rockwall Director, Jodi Willard, expressed optimism about the designation, stating, "This initiative represents a fantastic opportunity to showcase Rockwall as a premier tourism destination. The resources and support from the State Tourism Office will be instrumental in highlighting the unique attractions and charm of our community."


The Office of the Governor will begin designating cities that complete the certification process starting January 2025. Rockwall is proud to be among the select cities working towards this prestigious recognition.

About Visit Rockwall

As the official Destination Marketing Organization (DMO) for Rockwall, Texas, Visit Rockwall is responsible for promoting the city as a premier leisure tourism destination.

For more information about the Tourism Friendly Certified Community Program and its goals, please visit https://gov.texas.gov/travel-texas/tourism-friendly-texas.

Visit Rockwall.
972.771.5733 | VisitRockwall.com
ComeSeeUs@VisitRockwall.com | 697 E. Interstate 30, Rockwall, TX 75087



Visit Rockwall is working with the State's Travel Texas Office to pursue the Tourism Friendly Designation. The certification is a year long process and Rockwall is proud to pursue this designation.

	Q3 Ending 06/30/2024	Q2 Ending 03/31/2024	Q1 Ending 12/31/2023 2023-2024	YTD	
	Actual	Actual	Actual		Awarded/Received
Program Year Revenues Money Awarded Payments Received June 30, 2024					465,000.00 348,750.00
Expense					
Digital Advertising/Marketing	6,420.00	4,838.95	7,950.00	19,208.95	
Print Advertising/Marketing	27,213.30	8,543.43	1,767.69	37,524.42	
Misc Advertising/Marketing	7,111.95		3,131.96	10,243.91	
Sales/ Expo Travel	951.45	451.54	949.74	2,352.73	
Expo Registration Fees	4,265.13	5,150.00	1,125.00	10,540.13	
Conferences & Meetings	730.00				
Misc. Expenses			509.20	509.20	
Staffing	39,605.83	43,841.58	36,825.01	120,272.42	
Other Operational Expenses		499.42	4,433.25	4,932.67	
Events	7,319.73			7,319.73	
Professional Dues / Memberships		6,050.00	500.00	6,550.00	
Website Support	885.36	1,285.36	885.36	3,056.08	
Supplies	88.92	803.25	421.56	1,313.73	
Postage	1,212.40	1,428.30	912.30	3,553.00	
Total Expenses	95,804.07	72,891.83	59,411.07	228,106.97	228,106.97
Funds at end of Q3					120,643.03



MEMORANDUM

TO: Honorable Mayor & City Council Members

FROM: Kristy Teague – City Secretary/Asst. to the City Manager

DATE: August 2, 2024

SUBJECT: Possible City Charter Amendments

Councilmember McCallum has expressed interest in possible amendments to the City Charter and recently inquired from the city attorney regarding the process. City Attorney Frank Garza has advised the following:

- 1. A charter amendment may be initiated by city council, which, on its own motion, may order an election for the purpose of submitting a proposed charter amendment to the qualified voters of the city per Section §9.004(a) Tex Loc Govt Code. This would be done by council adopting an ordinance calling for an election identifying the proposed charter, which would then go to the voters. Under this provision, here is no requirements for a Charter Commission.
- 2. A Charter Review Commission is established per City Charter and makes recommendations for Charter amendments. Those charter amendment would need council approval to call an election and send them to the voters.
- 3. A petition signed by at least five percent (5%) of the qualified voters of the city or 20,000 qualified voters, whichever number is less per Section §9.004(a) Tex Loc Govt Code. When the requirements of a petition are met, the proposed amendments must be put to a vote. Council has no option but to call the election if charter amendments were submitted by the voters.

Councilmember McCallum will be present at Monday's meeting to discuss in more detail the possible amendment(s) he has in mind. Also, City Attorney Frank Garza will be able to answer any questions Council may have related to the associated timeline and statutory requirements.

The City Charter was originally adopted in January of 1985 and was thereafter amended in May of 1988, 1993, 1996, 2005 and – most recently – in 2015. Each Charter (Amendment) Election has occurred after a Charter Review Commission* was established by Council, met and made recommendations to Council concerning Charter-related propositions that should then go on a ballot for voters to consider.

^{*} Exception: A Charter Review Commission was established by City Council in the late 2008 to early 2009 timeframe; however, a Charter Amendment Election never ended up being called as a result of that Commission's work and associated recommendations at the time. All other times when the Council has formed a Charter Review Commission, a Charter Amendment Election has ultimately been called and held.



Building Inspections Department Monthly Report

June 2024

Permits

217 **Total Permits Issued:** 16 **Building Permits: Contractor Permits:** 201

Total Commercial Permit Values: \$40,015,846.78 **Building Permits:** \$37,988,316.00

Contractor Permits: \$2,027,530.78

\$137,783.50 **Total Fees Collected:**

Building Permits: \$99,226.23 **Contractor Permits:** \$38,557.27

Board of Adjustment

0 **Board of Adjustment Cases:**

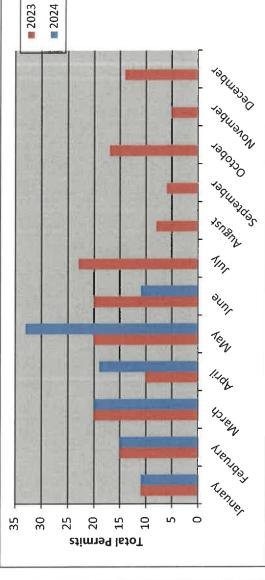
City of Rockwall PERMITS ISSUED - Summary by Type and Subtype For the Period 6/1/2024 to 6/30/2024

Type/Subtype	# of Permits Issued	Valuation of Work	Fees Charged
Commercial Building Permit	45	\$40,015,846.78	\$36,897.9
Addition	2	37,988,316.00	\$13,443.3
Backflow Permit	1	5,000.00	\$125.2
Concrete Permit	1	39,000.00	\$51.0
Electrical Permit	12	15,300.61	\$667.1
		130,000.00	\$101.00
Fence Permit	2 1	130,000.00	\$8,973.24
Irrigation Permit	·	6 000 00	\$6,973.24 \$139.49
Mechanical Permit	1	6,000.00	
Plumbing Permit	3	83,001.00	\$1,082.99
Remodel	10	1,305,566.00	\$10,849.90
Roofing Permit	3	429,563.17	\$349.61
Sign Permit	7	14,100.00	\$612.00
Solar Panel Permit	1		\$400.98
Temporary Construction Trailer	1		\$102.00
Residential Building Permit	171		\$100,375.55
Accessory Building Permit	2		\$5,644.10
Artificial Turf	1		\$0.00
Backflow Permit	1		\$76.50
Concrete Permit	3		\$612.00
Driveway Permit	2		\$389.64
Electrical Permit	12		\$1,220.00
Fence Permit	20		\$1,013.00
Generator	4		\$609.00
Irrigation Permit	11		\$837.00
Mechanical Permit	22		\$2,593.00
New Single Family Residential	11		\$79,628.78
Outdoor Kitchen Permit	1		\$51.00
Patio Cover/Pergola	7		\$990.61
Plumbing Permit	16		\$1,275.00
Pool	9		\$1,377.00
Remodel	2		\$252.50
Roofing Permit	43		\$3,277.50
Solar Panel Permit	1		\$375.92
Takeline - Seawall			\$51.00
Window & Door Permit	2		\$102.00
Short Term Rental	1		\$510.00
Non-Owner-Occupied	1		\$510.00
Tota	ls: 217		\$137,783.50

New Residential Permits

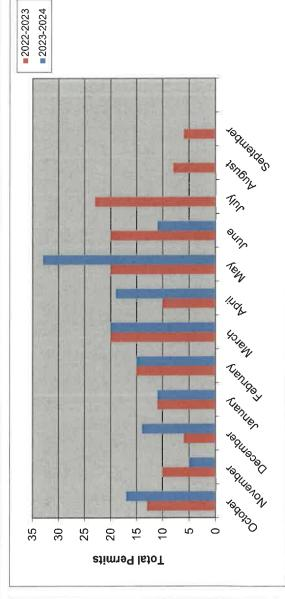
	₹	
		ļ
	V 69 V	ł
	6,	٠
	a.	ď
L		
ľ	_	ď
۲		3
	\$_	_
	Ξ	3
	a	3
_		4
_	C	3
	=	4
	=	2
	7	7
	4	ø
F		4
		٠
	6	ð
7		١
۱	_	ı
ľ	_	•

35		30	Ľ	sti U	Lim 20		1 61	oT 01		2	c		Venue	
	2024	11	15	20	19	33	11							109
Year	2023	11	15	20	10	20	20	23	∞	9	17	5	14	169
		January	February	March	April	May	June	July	August	September	October	November	December	Totals



New Residential Permits

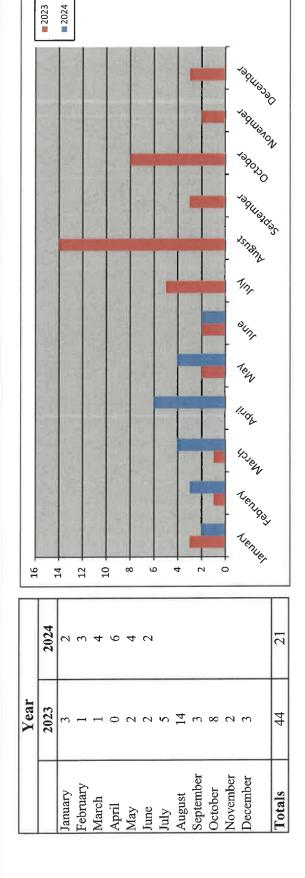
ermits Fiscal Year



	Year	
	2022-2023	2023-2024
October	13	17
November	10	5
December	9	14
January	11	11
February	15	15
March	20	20
April	10	19
May	20	33
June	20	11
July	23	
August	∞	
September	9	
Totals	162	145

Residential Remodel/Additions Permits

Calendar Year



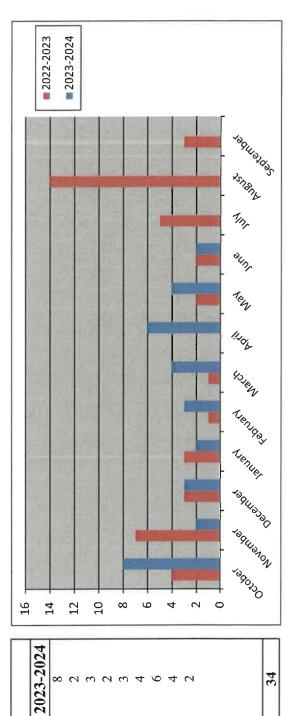
Residential Remodel/Additions Permits

2022-2023 Year

> November December

October

Fiscal Year



8 2 8 2 8 4 9 4 2

February

March

April

June

July

May

January

34

45

Totals

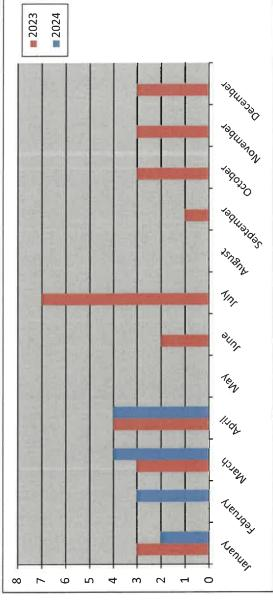
September

August

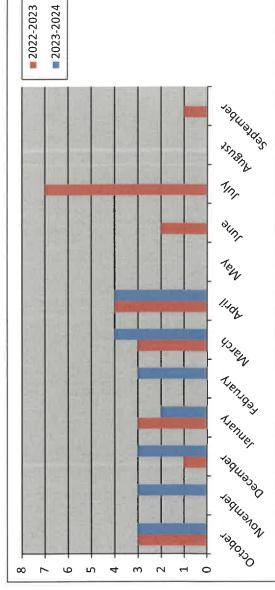
New Commercial Permits

	ear
۱	_
	\sim
r	
	<u>-</u>
	dar
P	O
	(T)
,	
	a
(
1	

	Year	
	2023	2024
January	3	2
February	0	3
March	3	4
April	4	4
May	0	0
June	2	0
July	7	
August	0	
September	1	
October	33	
November	3	
December	3	
Totals	29	13



New Commercial Permits

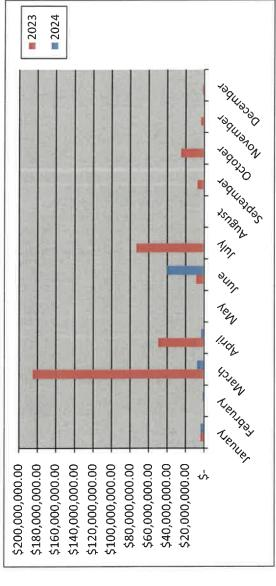


oer mber nber ry ary	2022-2023 3 0 1 3 0 0 3	2023-2024 3 3
nber nber ry ary	3 0 1 0	<i>c</i> c
November December January February March April	0 1 1 0 0	0
December January February March April	1 3 0	•
January February March April May	3	3
February March April May	0	2
March April May		33
April May	3	4
May	4	4
	0	0
June	7	0
July	7	
August	0	
September	1	
Totals 2	24	22

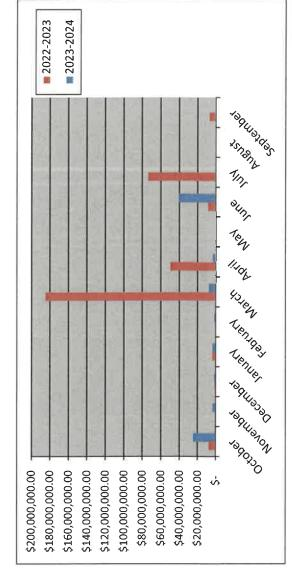
New Commercial Value

_
cA
ea
$\overline{}$
X
\sim
-
- 64
$\overline{}$
_
endar
-53
$\mathbf{\Psi}$
_
[E
~~4
ت
$\overline{}$

		Year		
		2023		2024
January	€	3,684,500.00	↔	3,628,000.00
February	∽	1	€>	1,600,000.00
March	€9	184,834,500.00	69	7,573,400.00
April	69	49,466,652.00	€9	3,400,000.00
May	↔	1	€9	1
June	↔	8,450,000.00	↔	40,015,846.78
July	\$	73,254,209.00		
August	€9	1		
September	649	7,200,000.00		
October	69	25,014,439.00		
November	€9	3,500,000.00		
December	↔	1,539,000.00		
Totals	89	356,943,300.00 \$	49	56,217,246.78
				,



New Commercial Value

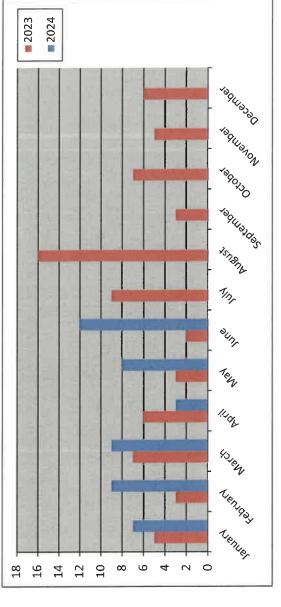


		Year		
		2022-2023		2023-2024
October	es.	7,472,450.00	€9	25,014,439.00
November	69	•	€9	3,500,000.00
December	69	1,000,000.00	€	1,539,000.00
January	€9	3,684,500.00	€	3,628,000.00
February	€9	•	↔	1,600,000.00
March	€9	184,834,500.00	↔	7,573,400.00
April	€9	49,466,652.00	€9	3,400,000.00
May	↔	•	↔	•
June	€9	8,450,000.00	↔	40,015,846.78
July	€9	73,254,209.00		
August	↔	•		
September	€9	7,200,000.00		
Totals	69	335.362.311.00	9	86.270.685.78

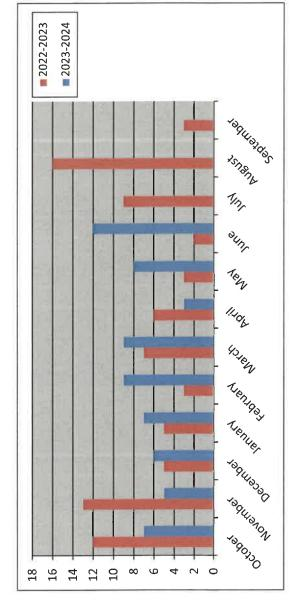
Commercial Remodel Permits

	1
	a
	ear
١	$\breve{\varkappa}$
į	
	ar
	a
	ö
	口
	ā
	ಡ
	ت
•	

	Year	
	2023	2024
January	5	7
February	e	6
March	7	6
April	9	33
May	3	∞
June	2	12
July	6	
August	16	
September	3	
October	7	
November	5	
December	9	
Totals	72	48



Commercial Remodel Permits

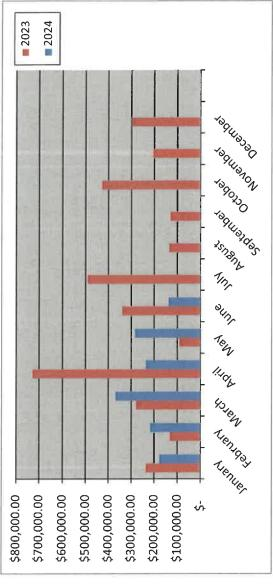


5 5 5 7 7 7 7 9 9 9 9 9 9 9 9 9 9 9 9 9		Year	
mber 12 mber 5 my 5 nary 7 h 6 6 st 16 mber 3		2022-2023	2023-2024
mber 13 mber 5 rry 5 nary 7 h 6 6 2 2 2 st 16 smber 3	October	12	7
mber 5 try 5 tary 3 h 7 h 6 6 3 st 16 smber 3	November	13	5
rry 5 hh 7 6 6 3 2 2 9 st 16 mber 3	December	S	9
h 7 7 6 6 3 3 2 2 9 8t 16 mber 3	January	S	7
h 7 6 6 3 3 2 2 9 st 16 mber 3	February	8	6
6 3 2 2 9 9 st 16 mber 3	March	7	6
3 2 9 9 st 16 mber 3	April	9	С
2 9 9 st 16 mber 3	May	33	∞
9 16 mber 3	June	2	12
16 3	July	6	
ber 3	August	16	
0	September	60	
70			
94	Totals	84	99


Total Fees Collected

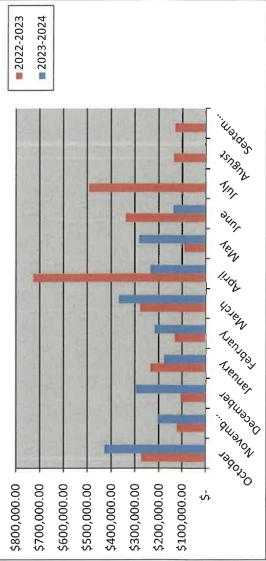
Calendar Year

		xear		
		2023		2024
January	643	235,769.45	64	177,441.82
February	6	131,295.33	↔	217,495.76
March	\$	278,577.39	69	368,481.32
April	€9	727,627.76	↔	236,650.24
May	↔	91,036.40	↔	283,718.89
June	↔	338,892.45	↔	137,783.50
July	↔	491,588.49		
August	↔	135,201.61		
September	↔	129,729.04		
October	S	428,622.49		
November	↔	204,858.87		
December	€⁄3	295,452.22		
Totals	9	3,488,651,50	6 7.	1.421.53



Total Fees Collected





CERTIFICATES OF OCCUPANCY ISSUED

For the Period 6/1/2024 to 6/30/2024

Permit Number Application Date Issue Date	Permit Type Subtype Status of Permit Business Name	Site Address Parcel Number Subdivision Name Plan Number	Valuation	Total Fees Total SQFT	Fees Paid
CO2024-104 06/03/2024	Certificate of Occupancy	103 S SAN JACINTO ST,		\$76.50	\$76.50
06/11/2024	ISSUED Hazel & Olive	ROCKWALL, TX 75087			
Contact Type	Contact Name Business Phone	Contact Address			
Applicant	Taylor Johnson	103 S San Jacinto St	Rockwall	TX	75087
Business Owner	Taylor Johnson 281-761-4549	103 S San Jacinto St	Rockwall	TX	75087
Property Owner	Greg Fox	160 Bay Crest Trail	Heath	TX	75087
Inspection Report	(Taylor Johnson	103 S San Jacinto St	Rockwall	TX	75087
Contractors					
CO2024-71	Certificate of Occupancy			#70.50	#70.50
04/04/2024		2525 HORIZON RD,		\$76.50	\$76.50
06/13/2024	ISSUED BLAST CARWASH	ROCKWALL, 75032			
Contact Type	Contact Name Business Phone	Contact Address			
Applicant	ibrahim Kassem	2525 Horizon Road	Rockwall	TX	75032
Business Owner	IBRAHIM KASSEM	2525 HORIZON RD	ROCKWALL	. TX	75032
Property Owner	ibrahim Kassem	2525 Horizon Road	Rockwall	TX	75032
Inspection Report	BRAHIM KASSEM	2525 HORIZON RD	ROCKWALL	. TX	75032
Contractors					
CO2024-73 04/08/2024	Certificate of Occupancy	1149 RIDGE RD,		\$76.50	\$76.50
06/17/2024	ISSUED HEALING TOUCH MASSA	ROCKWALL, TX, 75087 GE & SPA			

CERTIFICATES OF OCCUPANCY ISSUED

For the Period 6/1/2024 to 6/30/2024

Permit Number	Permit Type	Site Address			
Application Date Issue Date	Subtype Status of Permit	Parcel Number Subdivision Name		Total Fees	
Issue Date	Business Name	Plan Number	Valuation	Total SQFT	Fees Paid
Contact Type	Contact Name	Contact Address			
	Business Phone				
Applicant	Hongyan Wei	1149 Ridge Rd	Rockwall	tx	75087
Business Owner	HONGYAN WEI	1149 RIDGE RD	ROCKWALL	Tx	75087
Property Owner	Benbrooke Ridge Partners,L.P.	C/O Pretium Property Management LLC ,Attn: Po Box 1630	Ft Worth	tx	76101
Inspection Report (842 DALMALLEY LN	Coppell	TX	75019
Contractors					
CO2024-81	Certificate of Occupancy				
04/15/2024		320 DALTON RD,		\$76.50	\$76.50
06/10/2024	ISSUED	ROCKWALL, TX, 75087			
	Everbrook Academy				
. . .		Contact 6 days			
	Contact Name Business Phone	Contact Address			
Applicant	Justin Horn	4747 Williams Dr	Georgetown	TX	78633
Business Owner	Everbrook Academy, LLC	21333 Haggerty Rd, Suite 300	Novi	МІ	48375
Property Owner	National Retail Properties	450 South Orange Ave, Suite 900	Orlando	FL	32801
Inspection Report (Justin Horn	4747 Williams Dr	Georgetown	TX	78633
Applicant	Rod Blight, Evergreeen Academy	21333 Haggerty Road, Suite 300	Novi	MI	48375
Inspection Report 0	Rod Blight, Evergreeen Academy				
Contractors					
CO2024-98	Certificate of Occupancy				
05/14/2024		1491 S T L TOWNSEND		\$76.50	\$76.50
06/04/2024	ISSUED	DR, 119, ROCKWALL,			
	Mota Holdings Inc DBA Rob	ins Engineering			
	Moter Foldings in DDA 1100				

CERTIFICATES OF OCCUPANCY ISSUED

For the Period 6/1/2024 to 6/30/2024

Permit Number Application Date Issue Date Contact Type Applicant	Permit Type Subtype Status of Permit Business Name Contact Name Business Phone Samuel A. Mota	Site Address Parcel Number Subdivision Name Plan Number Contact Address	Valuation Rockwall	Total Fees Total SQFT	Fees Paid 75032
Арріїсані	Januel A. Mota	1007 Howblage Offole	1,00,111	.,,	, 0002
Business Owner	Samuel Alves Mota	1557 Trowbridge Circle	Rockwall	TX	75032
Property Owner	Saro Partners LLC	1450 TL Townsend Drive, 100	Rockwall	TX	75032
Inspection Report	C Samuel Mota	1557 Trowbridge Circle	Rockwall	TX	75032
Contractors					
TCO2024-109	Temporary Certificate of Occ	upancy		\$206.00	#206.00
06/12/2024	1001177	2210 RIDGE RD, ROCKWALL, 75087		\$306.00	\$306.00
06/12/2024	ISSUED Einstein Bagels #4249	ROCKWALL, 15001			
Contact Type	Contact Name Business Phone	Contact Address			
Applicant	Weldon Spurgeon	1915 Westridge Dr	Irving TX	TX	75038
Business Owner	Texas Bagels Inc. 972-550-1282	1915 Westridge Dr	Irving TX	TX	75038
Property Owner	2210 Ridge Road LLC.	1915 Westridge	Irving	TX	75038
Inspection Report	(Weldon Spurgeon	1915 Westridge Dr	Irving TX	TX	75038
Contractors					
TCO2024-110	Temporary Certificate of Occ	upancy		****	****
06/12/2024		2224 Ridge Rd, Rockwall,		\$306.00	\$306.00
06/13/2024	ISSUED	TX, 75087			
Occurs of Torre	Qdoba Mexican Eats # 3030	Contact Address			
Contact Type	Contact Name Business Phone	Contact Address			
Applicant	Weldon Spurgeon	1915 Westridge Dr	Irving TX	TX	75038
Business Owner	Southwest Mexican Eats #3030	2224 Ridge Rd	Rockwall	TX	75087
Property Owner	2224 Ridge Road LLC.	1915 Westridge	Irving	TX	75038
Inspection Report	(Weldon Spurgeon	1915 Westridge Dr	Irving TX	TX	75038
Contractors					

CERTIFICATES OF OCCUPANCY ISSUED

For the Period 6/1/2024 to 6/30/2024

Permit Number Application Date Issue Date Permit Type
Subtype
Status of Permit
Business Name

7


Site Address
Parcel Number
Subdivision Name
Plan Number

Total Fees
Total SQFT

Fees Paid

Valuation
Total Valuation:

Total Fees: \$994.50 Total Fees Paid: \$994.50



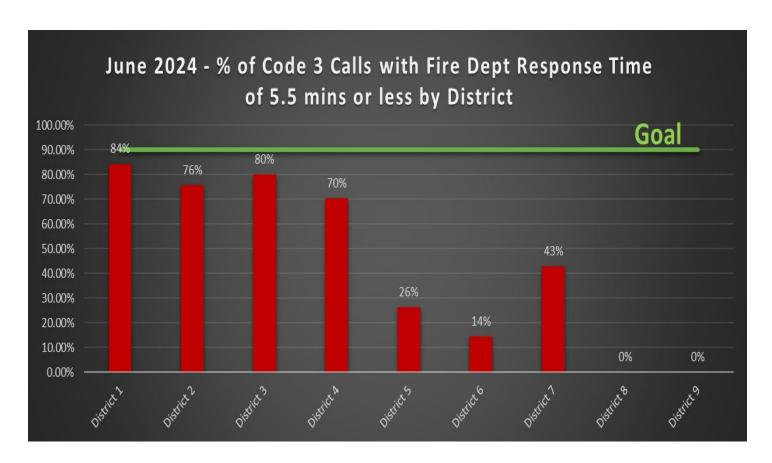
June 2024 Monthly Report



All Calls By NFIRS Call Type	Incident Count
111 Building fire	
118 Trash or rubbish fire, contained	1
131 Passenger vehicle fire (cars, pickups, SUV's)	2
142 Brush or brush-and-grass mixture fire	1
143 Grass fire	2
151 Outside rubbish, trash or waste fire	1
311 Medical assist, assist EMS crew	221
322 Motor vehicle accident with injuries	19
324 Motor vehicle accident with no injuries.	21
353 Removal of victim(s) from stalled elevator	2
360 Water & ice-related rescue, other	1
365 Watercraft rescue	1
411 Gasoline or other flammable liquid spill	3
412 Gas leak (natural gas or LPG)	7
422 Chemical spill or leak	1
424 Carbon monoxide incident	1
440 Electrical wiring/equipment problem, other	1
444 Power line down	16
445 Arcing, shorted electrical equipment	2
510 Person in distress, other	1
511 Lock-out	2
520 Water problem, other	4
522 Water or steam leak	2
531 Smoke or odor removal	1
542 Animal rescue	1
550 Smoke Detector Battery Change/Install	11
551 Assist police or other governmental agency	3
553 Public service	2
555 Defective elevator, no occupants	2
611 Dispatched & canceled en route	34
622 No incident found on arrival at dispatch address	7
631 Authorized controlled burning	1
651 Smoke scare, odor of smoke	6
652 Steam, vapor, fog or dust thought to be smoke	2
700 False alarm or false call, other	2
730 System malfunction, other	1
733 Smoke detector activation due to malfunction	6
735 Alarm system sounded due to malfunction	16
736 CO detector activation due to malfunction	3
740 Unintentional transmission of alarm, other	1
741 Sprinkler activation, no fire - unintentional	1
743 Smoke detector activation, no fire - unintentiona	al 13
745 Alarm system activation, no fire - unintentional	10
746 Carbon monoxide detector activation, no CO	1
814 Lightning strike (no fire)	1
Grand Total	439

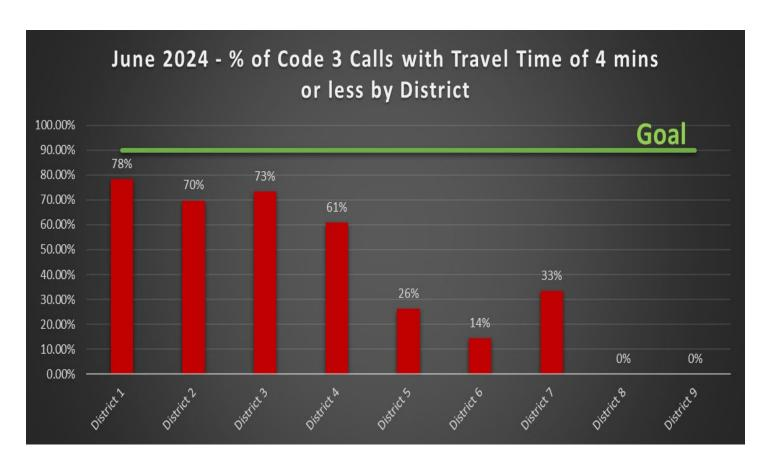
June 2024 Dispatch to Arrival Analysis

District	Total Number of Calls	Percent of Runs per District	Number of Calls in 5.5 mins or Less	Average FD Response Time Minutes	% in 5.5 min or less	Goal of 90%
District 1	102	29%	86	0:04:06	84%	90%
District 2	86	25%	65	0:04:31	76%	90%
District 3	45	13%	36	0:04:34	80%	90%
District 4	64	18%	45	0:04:48	70%	90%
District 5	19	5%	5	0:06:28	26%	90%
District 6	7	2%	1	0:06:00	14%	90%
District 7	21	6%	9	0:05:25	43%	90%
District 8	3	1%	0	0:11:34	0%	90%
District 9	1	0%	0	0:06:40	0%	90%
Department	348	100%	247	0:04:43	71%	90%



June 2024 Travel Times by District

District	Total Number of Calls	Percent of Runs per District	Number of Calls in 4 or Less	Average Travel Time Minutes	% in 4 min or less	Goal of 90%
District 1	102	29%	80	0:03:12	78%	90%
District 2	86	25%	60	0:03:42	70%	90%
District 3	45	13%	33	0:03:34	73%	90%
District 4	64	18%	39	0:03:44	61%	90%
District 5	19	5%	5	0:05:11	26%	90%
District 6	7	2%	1	0:05:18	14%	90%
District 7	21	6%	7	0:04:29	33%	90%
District 8	3	1%	0	0:10:33	0%	90%
District 9	1	0%	0	0:05:22	0%	90%
Department	348	100%	225	0:03:46	65%	90%





Total Dollar Losses

City of Rockwall
She New Horizon

Rockwall Fire Department

June 2024

Print Date/Time: 07/09/2024 09:46

Login ID: rck\dgang

Layer: All Areas: All

ORI Number: TX504

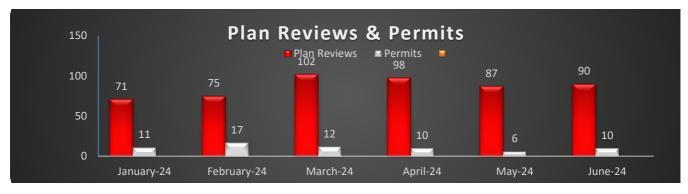
Incident Type: All Station: All

	Current Month	Last Month	Same Month Last Year	Year To Date	Last Year To Date
Total Property Loss:	\$10,000.00	\$0.00	\$1,000.00	\$48,000.00	\$995,430.00
Total Content Loss:	\$1,000.00	\$0.00	\$1,000.00	\$14,000.00	\$1,715,100.00
Total Property Pre-Incident Value:	\$0.00	\$0.00	\$58,565,976.00	\$518,574.00	\$115,906,966.00
Total Contents Pre-Incident Value	\$0.00	\$0.00	\$10,000.00	\$35,000.00	\$24,223,828.00
Total Losses:	\$11,000.00	\$.00	\$2,000.00	\$62,000.00	\$11,000.00
Total Value:	\$.00	\$.00	\$58,575,976.00	\$553,574.00	\$140,130,794.00

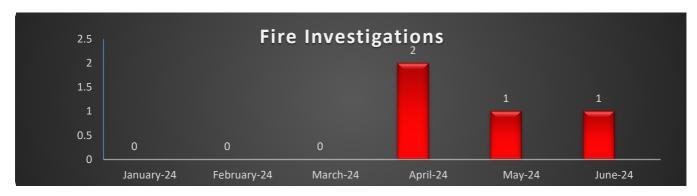
Fire Prevention, Education, & Investigations Division Monthly Report June 2024















Monthly Report June 2024





CONCERT BY THE LAKE 2000 ATTENDEES



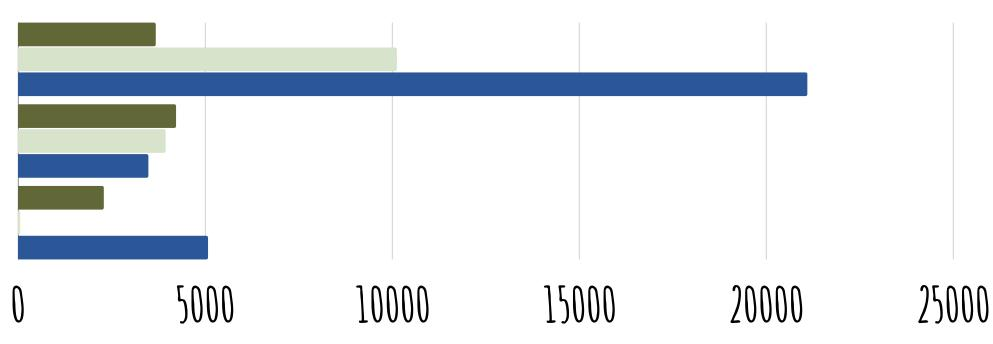
JUNE SENIOR LUNCHEON 60 ATTENDEES



REVENUE NUMBERS

APR:
MAY:
JUNE:





Upcoming:

RBSL games begin	August 26, 2024
Mother Son Dance	September 21, 2024


PARKS PROJECT UPDATE-JUNE 2024



MYERS STORM DAMAGE CLEAN UP



LOFLAND PAVILION REPAIRS



TUTTLE CANOPY CLEAN UP



GLORIA WILLIAMS PARK SIGN

Other Projects

PREP FOR JULY 4TH & CONCERT BY THE LAKE

Rockwall Police Department Monthly Activity Report

June-2024

ACTIVITY	CURRENT MONTH JUNE	PREVIOUS MONTH MAY	YTD 2024	YTD 2023	YTD % CHANGE		
	JUIL	PART 1 OFF		2023	CHANGE		
Homicide / Manslaughter	0	0	0	0	0.00%		
Sexual Assault	2	1	2	5	-60.00%		
Robbery	0	1	4	7	-42.86%		
Aggravated Assault	5	0	18	12	50.00%		
Burglary	5	7	29	21	38.10%		
Larceny	55	56	262	309	-15.21%		
Motor Vehicle Theft	4	7	14	42	-66.67%		
TOTAL PART I	72	65	329	396	-16.92%		
TOTAL PART II	109	69	617	728	-15.25%		
TOTAL OFFENSES	181	134	946	1124	-15.84%		
ADDITIONAL STATISTICS							
FAMILY VIOLENCE	17	21	82	60	36.67%		
D.W.I.	11	16	73	75	-2.67%		
ARRESTS							
FELONY	18	13	117	152	-23.03%		
MISDEMEANOR	53	17	276	300	-8.00%		
WARRANT ARREST	15	5	48	44	9.09%		
JUVENILE	5	4	33	32	3.13%		
TOTAL ARRESTS	91	39	474	528	-10.23%		
		DISPAT	ГСН				
CALLS FOR SERVICE	2300	2378	14393	15194	-5.27%		
		ACCIDE	NTS				
INJURY	2	2	10	9	11.11%		
NON-INJURY	107	102	761	512	48.63%		
FATALITY	1	0	1	2	-50.00%		
TOTAL	110	104	772	523	47.61%		
		FALSE AL	ARMS				
RESIDENT ALARMS	52	41	264	272	-2.94%		
BUSINESS ALARMS	157	158	872	852	2.35%		
TOTAL FALSE ALARMS	209	199	1136	1124	1.07%		
Estimated Lost Hours	137.94	131.34	749.76	741.84	1.07%		
Estimated Cost	\$3,281.30	\$3,124.30	\$17,835.20	\$17,646.80	1.07%		

ROCKWALL NARCOTICS UNIT

	Number of Cases	1			
	Arrests	0			
	Arrest Warrants	0			
	Search Warrants	0			
	Seized				

Sales Tax Collections - Rolling 36 Months

	General Fund	TIF	
	Sales Tax	Sales Tax	
Jul-21	1,877,982	22,940	
Aug-21	1,930,521	24,860	
Sep-21	1,882,276	27,803	
Oct-21	1,860,016	19,744	
Nov-21	2,317,862	21,385	
Dec-21	1,963,345	23,464	
Jan-22	2,040,002	20,495	
Feb-22	2,664,185	23,976	
Mar-22	1,786,902	21,605	
Apr-22	1,633,850	17,548	
May-22	2,559,349	26,254	
Jun-22	2,050,066	25,127	
Jul-22	2,135,457	29,738	
Aug-22	2,381,510	34,190	
Sep-22	2,092,217	36,105	
Oct-22	2,177,040	25,420	
Nov-22	2,291,130	17,990	
Dec-22	2,068,593	21,213	
Jan-23	2,231,654	21,134	
Feb-23	2,792,696	24,982	
Mar-23	1,949,994	20,438	
Apr-23	1,938,490	24,487	
May-23	2,631,033	26,766	
Jun-23	1,859,485	29,862	
Jul-23	2,169,495	30,350	

2,483,321

2,149,947

2,260,609

2,407,536

2,054,537

2,300,943

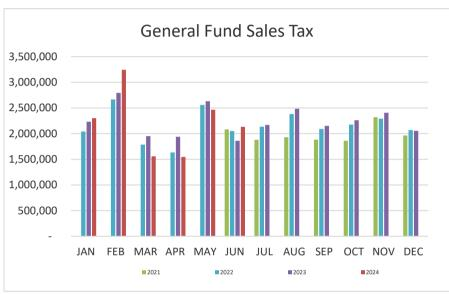
3,243,321

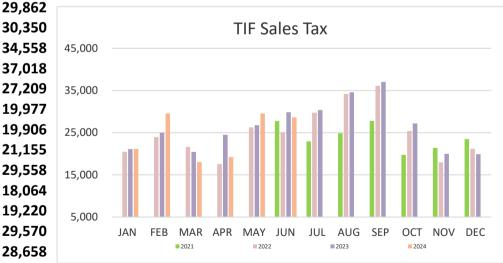
1,559,068

1,544,681

2,464,214

2,130,506





Notes:

Aug-23

Sep-23

Oct-23

Nov-23

Dec-23

Jan-24

Feb-24

Mar-24

Apr-24

May-24

Jun-24

75% of total sales tax collected is deposited to the General Fund each month

Comptroller tracks sales tax generated in the TIF and reports it monthly

75% of TIF sales tax (city share) is pledged to the TIF

	Total Gallons	Daily Average	Maximum Day
Apr-22	281,707,217	9,390,241	11,718,730
May-22	356,050,664	11,485,506	15,634,756
Jun-22	496,374,560	16,545,820	21,414,344
Jul-22	679,705,160	21,925,974	24,474,168
Aug-22	534,145,350	17,230,494	23,206,750
Sep-22	434,247,536	14,474,915	17,617,728
Oct-22	421,229,833	13,588,058	17,692,206
Nov-22	228,795,657	7,626,522	11,187,251
Dec-22	249,341,535	8,043,275	12,260,392
Jan-23	243,528,725	7,855,765	11,040,666
Feb-23	198,103,255	7,075,116	8,544,708
Mar-23	220,326,930	7,107,320	10,825,669
Apr-23	292,874,560	9,762,486	13,280,734
May-23	355,482,851	11,467,189	16,032,988
Jun-23	491,086,630	16,369,555	21,693,510
Jul-23	587,439,800	18,949,672	23,599,534
Aug-23	742,795,770	23,961,154	25,727,492
Sep-23	637,062,410	21,235,410	31,876,280
Oct-23	461,067,498	14,873,145	20,317,822
Nov-23	307,169,395	10,238,981	12,875,885
Dec-23	277,770,415	8,960,337	13,375,678
Jan-24	326,749,166	10,540,296	21,931,696
Feb-24	236,310,098	8,148,624	10,720,500
Mar-24	270,997,608	8,741,858	10,729,160
Apr-24	292,285,444	9,742,848	11,333,764
May-24	314,251,314	10,137,140	13,475,962
Jun-24	452,670,816	15,089,026	22,364,746

Source: SCADA Monthly Reports generated at the Water Pump Stations

